## Zoning Board of Adjustment Monday, May 2, 2022 6:30 p.m. City Hall Council Chambers 3 Washington Street, 2<sup>nd</sup> Floor

#### **AGENDA**

- I. Introduction of Board Members:
- II. Minutes of the Previous Meeting: April 4, 2022
- III. Unfinished Business:
- IV. Hearings:

**ZBA 22-06:** Petitioners, John B. & Judith A. Hulslander Living Trust, represented by James Phippard, of Brickstone Land Use Consultants, LLC, requests a Variance for property located at 0 Belmont Ave, Tax Map #598-030-000-000-000 that is in the Low Density District. The Petitioners requests a Variance to permit a building lot containing 5,625 square feet with 50 feet of frontage, and 50 feet width at the building line in the Low Density District where 10,000 square feet lot size, 60 feet of frontage, and 70 feet width at the building line is required, per Chapter 100, Article 3.3.2 of the Zoning Regulations.

**ZBA 22-07:** Petitioner, White House Group, represented by James Phippard, of Brickstone Land Use Consultants, LLC, requests a Variance for property located at 441 Main St., Keene, Tax Map #112-020-000-000 that is in the Low Density District. The Petitioner requests a Variance to permit a personal service establishment in an existing building in the Low Density District where a personal service establishment is not a permitted use per, Chapter 100, Article 3.3.5 of the Zoning Regulations.

**ZBA 22-08:** Petitioner, Brady Sullivan Keene Properties, LLC of 670 North Commercial St., Manchester, NH, represented by Amy Sanders of Fuss and O'Neill of 50 Commercial Street, Manchester, NH, requests a Variance for property located at 210-222 West St, Keene, Tax Map #576-009-000-000-000 that is in the Commerce District. The Petitioner requests a Variance to permit a multifamily dwelling with five residential units where residential uses are not a permitted use in the Commerce District per Chapter 100, Table 8-1 Permitted Principal Uses by Zoning District of the Zoning Regulations.

**ZBA 22-09:** Petitioners, Scoff and Kerry Bachynski of 136 Hastings Ave., Keene, requests a Variance for property located at 136 Hastings Ave., Tax Map #523-039-000-000-000 that is in the Low Density District. The Petitioners request a Variance to permit both the rear and side setbacks to six feet where 20 feet is required for the rear and 10 feet is required for the side setbacks in order to install an 18 foot above ground swimming pool, per Chapter 100, Article 3.3.2 of the Zoning Regulations. **ZBA 22-10:** Petitioner, Steve Sweeney of 146 Armory St., Keene, requests a Variance for property located at 146 Armory St., Tax Map #529-020-000-000-000 that is in the Low Density District. The Petitioner request a Variance to permit the installation of a proper driveway with one foot from the property line instead of the minimum of three feet, per Chapter 100, Article 9.3.2 of the Zoning Regulations.

- V. New Business:
- VI. Communications and Miscellaneous:
- VII. Non Public Session: (if required)
- VIII. Adjournment:

Page intentionally left blank

1 City of Keene **New Hampshire** 2 3 4 5 ZONING BOARD OF ADJUSTMENT 6 **MEETING MINUTES** 7 Monday, April 4, 2022 6:30 PM **Council Chambers** 8 **City Hall Members Present: Staff Present:** Joshua Gorman, Chair John Rogers, Zoning Administrator Jane Taylor Corinne Marcou, Zoning Clerk Michael Welsh Richard Clough **Members Not Present:** Joseph Hoppock, Vice Chair 9 10 11 I) Introduction of Board Members 12 13 Chair Gorman called the meeting to order at 6:30 PM and explained the procedures of the 14 meeting. Roll call was conducted. 15 16 II) Minutes of the Previous Meeting – March 7, 2022 17 18 Mr. Welsh made a motion to approve the meeting minutes of March 7, 2022. Ms. Taylor 19 seconded the motion, which passed by unanimous vote. 20 21 **III) Unfinished Business** 22 23 Chair Gorman asked if staff had any unfinished business. John Rogers, Zoning Administrator, 24 replied no. 25 26 IV) Hearings 27 A) ZBA 22-05: Petitioner, Aaron Wiswell, of 9 White Pine Way, Berwick, ME, 28 requests a Variance for property located at 0 West Street, Tax Map #577-025-000-000-000 that is in the Commerce District, owned by Judy L. Williams, Keene. The 29 Petitioner requests a Variance to permit a building lot consisting of 9,738 square 30 feet in the Commerce District where 15,000 square feet is required, per Chapter 31 32 100, Article 5.1.2 of the Zoning Regulations.

33

Chair Gorman asked to hear from staff. Mr. Rogers stated that this property is on West St., next

35 to where the old Sunoco station was, across from the Keene Inn and Mr. G's Store. He

36 continued that this was a non-conforming use as well as a non-conforming lot. Previously, it had

a two-family home on it, which is not a permitted use within the Commerce District. That

38 structure was demolished in late 2018 and now is a vacant lot. The Commerce District does

requires a 15,000 feet lot, and though the non-conforming use is gone, the lot itself is still non-

40 conforming regarding lot size. If this Variance were granted, the Applicant would present at the

next Planning Board meeting for the proposed site development. The proposed development

42 meets all the other Zoning requirements for setbacks, parking, etc. The Applicant is before the

Board for a Variance for the lot size.

43 44 45

41

Ms. Taylor asked about the changes to the Land Development Code (LDC), questioning if the lot size requirement was the same on the previous Zoning Codes. Mr. Rogers replied yes, that is correct. Lot sizes did not change in the Commerce District with the new LDC.

47 48 49

46

Chair Gorman asked if the Board had more questions for Mr. Rogers. Hearing none, he asked the Applicant to speak.

505152

53

54

55

56

57

58

59

60

61

62

63

64

65

66

67

68

Jim Phippard of Brickstone Land Use Consultants stated that he is speaking on behalf of the property owner, Judy Williams, and the Applicant, Aaron Wiswell. He continued that this existing property is located on the south side of West St. as outlined in red on the plan he has shown. This block of properties are all zoned Commerce, which probably happened in the 1970s. Of the 33 existing lots between Pearl St. and the Ashuelot River, 27 are non-conforming due to lot size. That is an indication that all of these lots were created many years prior to the current Zoning Ordinances, making this a legal, non-conforming lot. The original house was created in the early 1900s, and a duplex on the lot was built in the 1920's. Mr. Phippard noted that his father used to live in one of the units in the 1940's. He further noted that the duplex was there for many years before it was torn down. He thinks the demolition Mr. Rogers spoke of was completed in February 2019. The lots were legal at the time they were created and legal when the buildings were built. The lot sizes became non-conforming when this area was zoned Commerce, as West St. is one of the busiest streets in the City, and the Commerce District is very traffic-dependent to support businesses. He believes that is how these lots became nonconforming. The Zoning changed citywide a couple times since then, in the 1980's and 1990's. While he has been in this practice, he has watched many properties becoming non-conforming. As a result, he ends up coming before the Board to ask permission to do different things on those

69 70 71

72

73

74

75

Mr. Phippard continued that this property is 9,738 square feet and is non-conforming because 15,000 square feet is the required minimum lot size in the Commerce District. The Williams family purchased the property in 1956 with their daughter, Judy Williams, inheriting the property. The property became non-conforming with all of these changes in zoning, but when the Williams purchased it, it was a legal lot with a building already on it, and the duplex was

properties.

occupied for many years until it became in disrepair and was eventually torn down and removed.

Because it is undersized, none of the permitted uses are allowed without a Variance.

Mr. Phippard reviewed the criteria.

1. Granting the Variance would not be contrary to the public interest.

Mr. Phippard stated that he believes this is true, because this neighborhood is all developed lots, with existing buildings. He continued that some are in residential use and some are commercial use. The lot in question is 0.23 acres. Every other lot on Richardson Court, except for the one at the end, is smaller. All are occupied with single-family, two-family residences, or offices. The lots between Bridge Court and Richardson Court, are all smaller than the existing lot that his clients are asking for permission to build on. The character of the neighborhood has been well established for decades, because these are all older homes and buildings, not new ones that were built recently under the current Codes.

He continued that he believes allowing this lot to be developed is in the public interest. It is currently a vacant lot, and over time, vacant lots can become unkempt and possibly un-mowed, and collect trash and/or become hangouts. It is in the public interest to allow vacant lots to be redeveloped, especially if it can be done in accordance with the latest Zoning requirements, is possible with this property. His clients propose a commercial development on this property that meets all of the other zone dimensional requirements, including the setbacks, lot coverage, and pavement setbacks. Everything complies with the requirements of the Commerce District except for the lot size. The lot size is the critical component. Without a Variance, his clients cannot do anything on this lot, regardless of other uses proposed. It is in the public interest to allow this to be re-developed in a manner consistent with the current zoning.

2. *If the Variance were granted, the spirit of the Ordinance would be observed.* 

Mr. Phippard stated that the spirit of the Ordinance in the Commerce District is to allow commercial development that is highly traffic dependent. A location like this on West St. is the epitome of a commercial lot. West St. has the highest traffic counts in the city, and highest visibility for businesses. The spirit of the Ordinance would be to build a new business on this property that can comply with the rest of the requirements in the Commerce District. They can do that here.

*Granting the Variance would do substantial justice.* 

Mr. Phippard stated that this is where you weigh the benefit to the public versus the benefit to the Applicant. He continued that there is no benefit to the public to deny a Variance to allow this property to be utilized, but there is certainly a benefit to the landowner, to allow this property to be re-developed as a commercial interest the way the Zoning calls for.

119 4. If the Variance were granted, the values of the surrounding properties would not be 120 diminished.

121

- 122 Mr. Phippard stated that he believes this is true. All of the properties in this area are developed, 123 and this is the vacant lot. He continued that the Board is not voting on the development plan he 124 is showing them now, as this is a concept plan for a business, which will go before the Planning 125 Board if his clients get the Variance they need. However, this concept plan shows that even 126 though it is an undersized lot, it can be developed in a manner permitted by Zoning. The 127 Applicant, Mr. Wiswell, owns several Aroma Joes throughout New England and was excited to 128 find this lot as Aroma Joes' buildings are small and do not have seating indoors or outdoors. 129 There are walk-up or drive-up windows to place and pick up orders, and then customers leave 130 the property. With no seating, Aroma Joes is entirely reliant on public access through sidewalks 131 or vehicle traffic into the site. [He showed on the concept plan and stated that] this is a narrow, 132 undersized lot, with one-way driveway entrance, and a customer would drive around the building
- 133 and place an order, pick it up, then exit onto West St. They propose an approximately 800-
- 134 square foot building, which meets the front, side, rear, and pavement setbacks, and complies with 135 lot coverage requirements. He expects the Planning Board would approve a plan like this, if his

136 clients are granted the Variance.

137 138

139

140

141

Mr. Phippard continued that he does not think this type of development would diminish the surrounding property values. His clients would provide screening with solid fencing and additional landscaping. The property today is un-mowed and unkempt, with trash starting to accumulate. This will prevent that from happening; it would become a well-maintained property and a new business for the city.

142 143 144

145 146

147

5. Unnecessary Hardship

- Owing to special conditions of the property that distinguish it from other properties in the area, denial of the variance would result in unnecessary hardship because:
- No fair and substantial relationship exists between the general public purposes of the ordinance provision and the specific application of that provision to the property because:

148 149

- 150 Mr. Phippard stated that a special condition exists on the property, created by the Zoning 151 changes. The City created these special conditions inadvertently when they changed the 152 dimensional requirements for the Commerce District or when they zoned this as Commerce,
- 153 because when the house was built and the property was lived in, it was all conforming. It met all 154 the Zone requirements. Now, this special condition exists, as it does for other nearby properties.
- 155 Nothing can be done on this property without a Variance, creating a uniquely special condition.

156

157 Mr. Welsh asked about the structure that was on the site prior, questioning the undersized lot and 158 if it would have been possible to also make the claim that it was in compliance with all of the 159 necessary setbacks, or was it larger than the permissible setbacks?

160

Mr. Rogers replied that Mr. Phippard might have information about that, but he himself can say that the prior building probably did not meet the setbacks. He continued that it did not meet the front setback, as it was very close to the sidewalk on West St., and it is questionable whether it met the side setback on the east side. He thinks it met the side setback on the west side.

Chair Gorman asked Mr. Rogers if it is accurate that it would not have even been an allowed use in today's Zoning Code. Mr. Rogers replied that is correct. He continued that the Commerce District does not allow for single-family or two-family homes. That is why all of the other properties, as Mr. Phippard explained, are legal, non-conforming homes.

Mr. Phippard stated that Mr. Rogers is correct; the previous duplex was too close to the front line, too close to the east side line, and had a non-conforming use because residential use is not a permitted use in the Commerce District. He continued that there were several zoning requirements that were non-conforming other than the size of the lot. He believes that because of the zone changes over time, that special condition was created, and because this lot can serve no other purpose without a zoning Variance, that is a difficult situation. A Variance is required to allow any development of any kind on this lot.

### *ii.* The proposed use is a reasonable one because:

Mr. Phippard stated that the proposed use, Aroma Joes, is reasonable because it meets all the other zone dimensional requirements. He continued that his clients have applied to the Planning Board. He continued that they have done a professional traffic report as this type of use in particular, a drive-through coffee shop, relies entirely on the pass by traffic on the street. The traffic engineer estimates 90% of the vehicle trips are generated out of the traffic already driving on West St. Thus, people are not leaving home and driving to Aroma Joes just to get a cup of coffee; they are stopping on their way to work or passing by doing other errands, which is the type of business Aroma Joes relies on. He provided traffic data from several existing Aroma Joes shops to prove that is true. Mr. Phippard continued that Mr. Wiswell owns several Aroma Joes and stated this is a reasonable use at this location with West St. having the highest traffic generation in the city, which Aroma Joes relies on pass by traffic.

B. Explain how, if the criteria in subparagraph (A) are not established, an unnecessary hardship will be deemed to exist if, and only if, owing to special conditions of the property that distinguish it from other properties in the area, the property cannot be reasonably used in strict conformance with the ordinance, and a variance is therefore necessary to enable a reasonable use of it.

Mr. Phippard stated that the same reasons of 5.A. apply to 5.B. This property became non-conforming due to zoning changes over the last 120 years. An older property existed that was legal at the time of creation but, with the more recent changes, it is unfair and unreasonable to the property owner not to be allowed a use for his property. The zoning inadvertently took away those uses; therefore, a Variance is required.

Chair Gorman asked if the Board had questions for Mr. Phippard. Hearing none, he stated that there are no members of the public present, so he will close the public hearing and will reopen it if needed. He asked the Board to deliberate.

1. Granting the Variance would not be contrary to the public interest.

Ms. Taylor stated that she has real concerns with this, continuing that her comments might simultaneously address the first, fifth, and third criteria. There is a large series of zoning laws, in large part created for good or bad by the NH Supreme Court. There is a long series of cases that began with something that Justice Souter wrote, but was updated in 2006 and 2007. It says, in summary, that if a parcel is not different from all the surrounding properties, the parcel is not considered unique just because it cannot be built on or developed in the way someone wants. It is not distinguished from the other properties. Her concern here, when she talks about the public interest, is that Mr. Phippard's presentation under the first criteria says 27 out of 33 existing lots are non-conforming, which indicates to her that this lot is not unique in its area.

Ms. Taylor continued that she is also concerned with an additional, high-traffic, commercial use. She is familiar with Aroma Joes and they put out a very nice product, however, traffic is already a nightmare on West St. She is concerned with how much of a public interest is the traffic that would be generated going through that site. She continued with her concerns with the stacking of vehicles while people are waiting for their orders, especially during high traffic times, and potentially adding another left-hand turn out of that particular site. She realizes that traffic is a Planning Board issue, but she has concerns that it would not be in the public interest to add another potentially high-traffic and traffic conflict site.

Mr. Welsh stated that Ms. Taylor raised some good points, and the thought of making a left-hand turn off the site is something he would think twice about, depending on the time of day. He continued that one of the things he is hopeful about is that he thinks the Planning Board will look at this closely, and with reference to the traffic study Mr. Phippard mentioned. Regarding the public interest and what is contrary to it, he thinks about why the Board is looking at this proposal in the first place. He thinks it is because the building was demolished and if it had not been, then they would be looking at rebuilding an existing, non-conforming structure. He thinks demolishing the building was in the public's interest. He thinks this is the best solution to their situation of looking at new construction on this otherwise very difficult site, and Mr. Phippard presents a good argument for public interest.

Chair Gorman stated that he looks at it in the complete opposite direction than Ms. Taylor does when it comes to the traffic count as it is his opinion that the traffic already exists. He does not disagree that it is less than favorable to try making a left-hand turn off of this property, but the fact remains that it is a lot and it is entitled to some form of use. He thinks the Court would agree with that, however, the City's zoning does not permit a use. It will end up being *something*, and he thinks that this use has only a small amount of traffic increase. To Mr.

247 Phippard's point, he does not think people are making Aroma Joes a destination. It is a drive-by activity, so it complements the already high, difficult to manage traffic count. Regarding the uniqueness, he agrees with Ms. Taylor that it is not unique in its size, but by way of not allowing a use for it, you are separating it from everything else, and he thinks that is where the injustice arises. The fact that every other similar property has a use, and this one does not, makes this situation unique.

Mr. Clough stated that West St. is on the Ten Year Plan for the NH Department of Transportation (NHDOT) and a major reconfiguration has been projected, including a median down the middle, which would create very limited access in very specific spots. He continued that when they say "Ten Year Plan," literally, it might be ten years from now when NHDOT would actually do this construction, so it is still early, but it has passed a few hurdles. That potential reconfiguration would mitigate many of the turning issues. He agrees that doing a left-hand turn into or out of that, from the wrong lane or the wrong direction, would be a nightmare. He continued that they need to be aware that that is an issue on the whole street as this lot is one of many. Many times, trying to pull into the Savings Bank of Walpole, he waits so long he loses patience, which is not good, either. He concluded that he can see the traffic concerns.

Chair Gorman stated that he thinks the only place you cannot do a left-hand turn is the parking lot for the plaza where Panera Bread is. Mr. Clough replied yes, there is a curb cut there so drivers can only turn right, and there are times, especially close to Starbucks, when you want to be able to go the other way. Chair Gorman stated that he agrees that this concern exists on the whole street. He continued that there probably is a way to correct it, but it would involve a redesign of the street. He does not think that eliminating this one use of Aroma Joes, they are coming anywhere near to solving the problem, or that by allowing the use, they would be creating a new problem. He thinks the size of the building is beneficial here, given that it will be small and does not allow seating, so it would just be transient customers coming and going.

Ms. Taylor stated that her point is that it is a matter of degree, in that it is an already terrible traffic situation, in her opinion, and she thinks that the Aroma Joes use would make it worse. She continued that it is not a matter of the building or building size.

Chair Gorman stated that he thinks this discussion so far has addressed other criteria, but they will continue their review.

2. If the Variance were granted, the spirit of the Ordinance would be observed.

Mr. Welsh stated that he is convinced that the spirit of the Ordinance, as the Applicant has stated, is to encourage vehicular traffic and vehicular use, and this use is consistent with that, since it is a drive-through. Chair Gorman stated that he agrees.

Ms. Taylor stated that she cannot cite pages or recite chapter and verse, but, the whole concept of increasing vehicular use is against what the Comprehensive Master Plan says, regarding

becoming a more walkable city. She continued that she is not so sure this application is within the spirit of the Ordinance.

292293

294

295

Chair Gorman stated that he thinks that the fact that it is the Commerce District, and this is a commercial activity, is a fair point and it probably meets the spirit of the Ordinance other than the size of the lot. He continued that at the end of the day, if the lot was bigger, the Board would not be discussing the amount of traffic it was going to generate.

296297298

*Granting the Variance would do substantial justice.* 

299300

301

302

Ms. Taylor stated that she thinks it is a detriment to the public that outweighs the benefit to the property owner. She continued that again, she goes back to the anticipated traffic use. She is not a traffic engineer, but she cannot guarantee that 90% of Aroma Joes traffic will be from people already on West St.

303304305

306

307

308

Mr. Welsh stated that he certainly sees the benefit to the Applicant. He continued that regarding detriment to the public, if measured by degree of compliance with the Zoning Ordinance, this strikes him as more in compliance, as a whole, than the vacant lot or the lot as it used to be. This use would move the property in the direction of more compliance, which, one could argue, is a direction that is of benefit to the public.

309 310 311

4. If the Variance were granted, the values of the surrounding properties would not be diminished.

312313314

315

316

Chair Gorman stated that strictly from a value standpoint, he thinks that putting a finished property on site, if anything, would raise the values of surrounding properties, as a vacant lot does not help surrounding values since a newly constructed, properly planned development should raise values in a Commerce District. He thinks it will have a positive effect.

317318

322

323

324

- 319 5. Unnecessary Hardship
- A. Owing to special conditions of the property that distinguish it from other properties in the area, denial of the variance would result in unnecessary hardship because:
  - i. No fair and substantial relationship exists between the general public purposes of the ordinance provision and the specific application of that provision to the property because: and

325 ii.

ii. The proposed use is a reasonable one because:

326

- Ms. Taylor cited a portion of *Garrison v. Town of Henniker*, a 2006 case: "To demonstrate unnecessary hardship, applicants must show that the zoning restriction as applied to their
- 329 property interferes with the reasonable use, considering the unique setting of the property in its
- 330 environment." She continued that a later case says, "They must demonstrate that the proposed
- 331 site is unique compared to surrounding lots." She thinks it is a threshold issue. This lot is
- 332 clearly not unique in comparison to its surrounding lots, demonstrated by the Applicant.

333 Whether it is reasonable or not is something that, to her, becomes a secondary inquiry, and she is 334 not sure that it is a reasonable use.

335

336 Mr. Welsh stated that regarding reasonableness, it is a permitted use, and a way of making a 337 permitted use out of that small drive-through. He continued that he cannot imagine how you 338 could locate any of the other permitted uses on a structure of that size on a lot of this sort. He is 339 convinced that it is reasonable and that 5.A.i. is also satisfied.

340

341 Chair Gorman stated that he thinks some of his earlier commentary touched on his stance on 5.A. 342 He continued, adding that the use is reasonable, given that if the lot were a few thousand square 343 feet bigger, Aroma Joes could be built tomorrow.

344 345

346

347

348

В. Explain how, if the criteria in subparagraph (A) are not established, an unnecessary hardship will be deemed to exist if, and only if, owing to special conditions of the property that distinguish it from other properties in the area, the property cannot be reasonably used in strict conformance with the ordinance, and a variance is therefore necessary to enable a reasonable use of it.

349 350

- 351 Chair Gorman stated that he has no struggle with 5.B., since there is no use allowed in the 352 Zoning Code for this property without a Variance. He continued that he thinks it is safe to say
- 353 that 5.B. is satisfied, in that a Variance would be necessary for anything other than keeping it a
- 354 vacant lot.

1.

355

356 Ms. Taylor stated that she is not convinced that if this use were not allowed, there would not be 357 another use that might be reasonable. She continued that she cannot say affirmatively that just 358 because there is one proposal she does not believe would be reasonable that no other reasonable 359 use would be allowed.

360

Chair Gorman replied that a Variance would be required for any use. Ms. Taylor replied yes.

Mr. Welsh made a motion to approve ZBA 22-05. Mr. Clough seconded the motion.

*Granting the Variance would not be contrary to the public interest.* 

361 362 363

364

365

366

367

368 2. *If the Variance were granted, the spirit of the Ordinance would be observed.* 

369

370

Met with a vote of 3-1. Ms. Taylor was opposed.

371

372 373 3. *Granting the Variance would do substantial justice.* 

374

375 Met with a vote of 3-1. Ms. Taylor was opposed.

Met with a vote of 4-0.

376						
377	<i>4</i> .	If the Variance were granted, the values of the surrounding properties would not be				
378	dimin	ished.				
379						
380	Met v	vith a vote of 4-0.				
381						
382	<i>5</i> .	Unnecessary Hardship				
383	A.	Owing to special conditions of the property that distinguish it from other properties in the				
384		denial of the variance would result in unnecessary hardship because				
385	i.	No fair and substantial relationship exists between the general public purposes of the				
386		ance provision and the specific application of that provision to the property because:				
387	and					
388	ii.	The proposed use is a reasonable one because:				
389						
390	Met with a vote of 3-1. Ms. Taylor was opposed.					
391						
392	The n	notion to approve ZBA 22-05 passed with a vote of 3-1. Ms. Taylor was opposed.				
393	<b>T</b> 7.					
394	V)	New Business				
395	Clasia	Common solved stoff if there is any new bysiness. Me Money newlied that the only item is				
396 397		Gorman asked staff if there is any new business. Ms. Marcou replied that the only item is inder that the spring 2022 Planning & Zoning Conference is two free, online conferences,				
398		days April 30 and May 7, from 9 AM to 12 PM. She continued that she emailed the Board				
399		etails, so they can register if they would like. Ms. Taylor requested the email be resent to				
400		As. Marcou replied yes. She continued that the online sessions will also be recorded, for				
401		e who cannot make it and would be interested in reviewing them at a later date.				
402	рсорг	e who cannot make it and would be interested in reviewing them at a rater date.				
403	VI)	Communications and Miscellaneous				
404	<b>V 1</b> )	Communications and Miscenaneous				
405	VII	Non-public Session (if required)				
406	V 11,	1001 public besidon (in required)				
407	VII	I) <u>Adjournment</u>				
408	,					
409	There	being no further business, Chair Gorman adjourned the meeting at 7:14 PM.				
410						
411	Respe	ectfully submitted by,				
412	-	Reida, Minute Taker				
413						
414	Revie	ewed and edited by,				
415		ne Marcou, Zoning Clerk				

Page intentionally left blank

# O BELMONT AVE. ZBA 22-06



Petitioner requests a building lot containing 5,625 sq ft with 50 ft frontage & 50 ft width at building line where 10,000 sq ft lot size, 60 ft frontage & 70 ft width at building line is required per Article 3.3.2 of the Zoning Regulations.



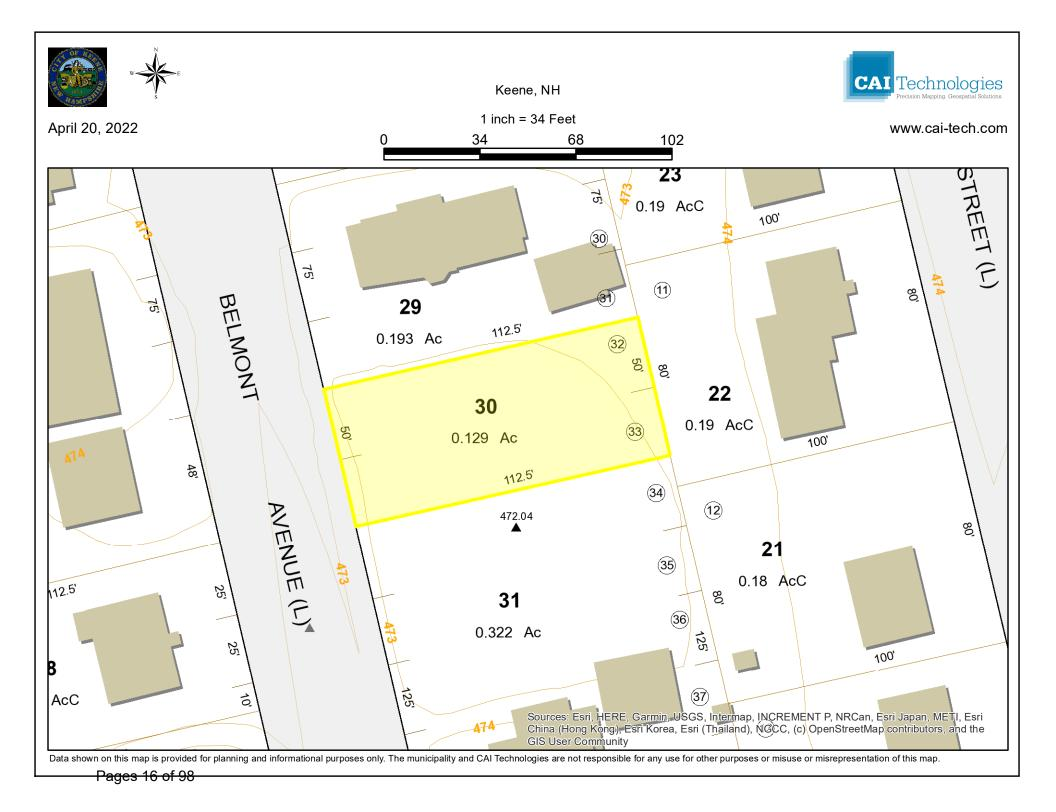
## **NOTICE OF HEARING**

## **ZBA 22-06**

A meeting of the Zoning Board of Adjustment will be held on Monday, May 2, 2022, at 6:30 PM in City Hall Council Chambers, 2<sup>nd</sup> floor, 3 Washington St, Keene, New Hampshire to consider the following petition. Petitioners, John B. & Judith A. Hulslander Living Trust, represented by James Phippard, of Brickstone Land Use Consultants, LLC, requests a Variance for property located at 0 Belmont Ave, Tax Map #598-030-000-000-000 that is in the Low Density District. The Petitioners requests a Variance to permit a building lot containing 5,625 square feet with 50 feet of frontage, and 50 feet width at the building line in the Low Density District where 10,000 square feet lot size, 60 feet of frontage, and 70 feet width at the building line is required, per Chapter 100, Article 3.3.2 of the Zoning Regulations.

This application is available for public review in the Community Development Department at City Hall, 3 Washington Street, Keene, NH 03431 between the hours of 8:00 am and 4:30 pm. or online at <a href="https://keenenh.gov/zoning-board-adjustment">https://keenenh.gov/zoning-board-adjustment</a>

Corinne Marcou, Zoning Clerk
Notice issuance date April 21, 2022



# Zoning Board of Adjustment Variance Application



For Office Use Only:
Case No. ZBA22-CC
Date Filled 4 / IB/2 2
Rec'd By AA
Page \_\_\_\_\_of 2
Rev'd by \_\_\_\_

If you have questions on how to complete this form, please call: (603) 352-5440 or email: communitydevelopment@keenenh.gov

SECTION 1: CONTACT INFORMATION  I hereby certify that I am the owner, applicant, or the authorized agent of the owner of the property upon which this appeal is sought and
that all information provided by me is true under penalty of law. If applicant or authorized agent, a signed notification from the property owner is required.
OWNER / APPLICANT
NAME/COMPANY: John B & Judith A Hulslander Living Trust
MAILING ADDRESS: 28 Lucinda Terrce Keene NH 03431
PHONE:
EMAIL:
SIGNATURE: John D. Hambander
PRINTED NAME: John B Hulslander
APPLICANT (if different than Owner/Applicant)
NAME/COMPANY: SAME AS OWNER
MAILING ADDRESS:
PHONE:
EMAIL:
PRINTED NAME: John B Hulslander  PRINTED NAME: John B Hulslander
PRINTED NAME: John B Hulslander
AUTHORIZED AGENT (if different than Owner/Applicant)
NAME/COMPANY: James Phippard / Brickstone Land Use Consultants LLC
MAILING ADDRESS: 185 Winchester Street Keene NH 03431
PHONE: (603) 357-0116
iphippard@ne.rr.com
SIGNATURE: PP
PRINTED NAME: James P Phippard

#### **SECTION 2: PROPERTY INFORMATION**

Property Address: 0 Belmont Ave

Tax Map Parcel Number: 598-030-000-000

Zoning District: Low Density

Lot Dimensions: Front: 50'+/- Rear: 50'+/- Side: 112.5'+/- Side: 112'+/-

Lot Area: Acres: 0.13 Square Feet: 5,625

% of Lot Covered by Structures (buildings, garages, pools, decks, etc): Existing: 0 Proposed: 21.8%

% of Impervious Coverage (structures plus driveways and/or parking areas, etc): Existing: 0 Proposed: 33.5%

Present Use: Vacant Lot

Proposed Use: Single Family Residence

#### **SECTION 3: WRITTEN NARRATIVE**

**Article 25.5.4.A.:** Describe the property location, owner of the subject property, and explain the purpose and effect of, and justification for, the proposed variance.

A Variance is requested from Article (s)	of the Zoning Regulations to permit:
See Attached	
Briefly describe your responses to each criteria, using	additional sheets if necessary:
1. Granting the variance would not be contrary to th	e public interest because:

**SECTION 4: APPLICANTION CRITERIA** 

2. If the variance were granted, the spirit of the ordinance would be observed because:	<b>国际省域</b>
3. Granting the variance would do substantial justice because:	

If the variance were granted, the values of the surrounding properties would not be diminished because:
Unnecessary Hardship
A. Owing to special conditions of the property that distinguish it from other properties in the area, denial of the variance would result in unnecessary hardship because:  i. No fair and substantial relationship exists between the general public purposes of the ordinance prov sion and the specific application of that provision to the property because:
A. Owing to special conditions of the property that distinguish it from other properties in the area, denial of the variance would result in unnecessary hardship because: i. No fair and substantial relationship exists between the general public purposes of the ordinance prov
A. Owing to special conditions of the property that distinguish it from other properties in the area, denial of the variance would result in unnecessary hardship because: i. No fair and substantial relationship exists between the general public purposes of the ordinance prov
A. Owing to special conditions of the property that distinguish it from other properties in the area, denial of the variance would result in unnecessary hardship because: i. No fair and substantial relationship exists between the general public purposes of the ordinance prov
A. Owing to special conditions of the property that distinguish it from other properties in the area, denial of the variance would result in unnecessary hardship because: i. No fair and substantial relationship exists between the general public purposes of the ordinance prov
A. Owing to special conditions of the property that distinguish it from other properties in the area, denial of the variance would result in unnecessary hardship because: i. No fair and substantial relationship exists between the general public purposes of the ordinance prov
A. Owing to special conditions of the property that distinguish it from other properties in the area, denial of the variance would result in unnecessary hardship because: i. No fair and substantial relationship exists between the general public purposes of the ordinance prov
A. Owing to special conditions of the property that distinguish it from other properties in the area, denial of the variance would result in unnecessary hardship because: i. No fair and substantial relationship exists between the general public purposes of the ordinance prov
A. Owing to special conditions of the property that distinguish it from other properties in the area, denial of the variance would result in unnecessary hardship because: i. No fair and substantial relationship exists between the general public purposes of the ordinance prov

and ii. The proposed use	e is a reasonable on	e because:		
B. Explain how, if the o	rriterial in subnarae	ranh (A) are not esta	phliched an unneress	ary hardshin will he
deemed to exist if a properties in the ar	ind only if, owing to ea, the property car	special conditions o	f the property that sed in strict conform	distinguish it from other ance with the ordinance,

#### PROPERTY ADDRESS 0 Belmont Avenue

#### APPLICATION FOR A VARIANCE

A variance is requested from Section (s) 3.3.2 of the Land Development Code of the Keene Zoning Ordinance to permit: A building lot containing 5625 sf with 50 feet of frontage, and 50 feet width at the building line in the Low Density District where 10,000 sf lot size, 60 feet of frontage and 70 feet width at the building line is required.

Background: This is a legal nonconforming lot that was purchased by the Hulslander family in 1959. At that time, 4000 sf was the minimum lot size required in the Single Family district. This was a legal building lot. In the 1970's the zone dimensional requirements were changed to require a minimum of 10,000 sf for a lot in the Low Density district, making this lot nonconforming. A variance was granted in 1980 to allow a building on this lot, however the variance expired before it could be used. The zone dimensional requirements were changed again in the mid 1980's to require a minimum land area of 15,000 sf in the LD district with 60 feet of frontage and 80 feet lot width at the building line. In 1988 a variance was applied for to construct a single family home on this lot. It was denied, in part, on the basis that the lot was just too small being less than half of the required minimum lot size. Since that time there have been material changes to the ordinances such that now only 10,000 sf is required for a lot in the LD district. This material change is significant and justifies hearing a new variance application to allow a building on this lot.

In 1924 a development plan entitled Baker Manor, by the Independent Land Company was approved off Baker Street. It created Belmont Avenue and Brown Street and 129 tracts of land, most of which were 25 feet in width and 112.5 feet deep. Tracts were purchased and combined to form building lots of various sizes. A review of the existing lots in this neighborhood today shows that along Belmont Avenue there are 68 lots which vary in size from 0.129 acres to 0.63 acres. 48 lots are nonconforming due to lot size. There are three other lots which are identical in size to this lot and are fully developed with single family homes and garages.

## DESCRIBE BRIEFLY YOUR RESPONSE TO EACH CONDITION:

### 1. Granting the Variance would not be contrary to the public interest because:

Residential building lots are in short supply in the City of Keene. This is a vacant lot in an existing residential neighborhood served by city water and city sewer. The entire neighborhood on Belmont Avenue and Colby Street is in the Low Density district. There are 68 existing lots, 48 of which are nonconforming due to lot size and/or lot frontage. The lots vary in size from 0.129 acres to 0.63 acres. It is in the public interest to allow construction on a vacant lot which is similar in size to the other lots in the neighborhood. The applicant is proposing to construct a small single

family home which will conform to all building setbacks, building coverage and lot coverage. A new single family home will enhance the appearance of this property and enhance the property value, increasing property taxes for this lot.

- 2. If the variance were granted, the spirit of the ordinance would be observed because: The spirit of the ordinance in this case is to allow low intensity single family development on lots with city water and city sewer. The proposed use for this lot is a small single family residence on city water and city sewer. The proposed new residence will meet all building setback requirements and all lot coverage requirements. This is a perfect site for a small single family dwelling. This meets the spirit of the ordinance.
- 3. Granting the variance would do substantial justice because: This is an existing vacant lot, the last undeveloped lot in this subdivision. It was made legally nonconforming due to zone changes by the City of Keene over the years. The applicant is proposing a small single family dwelling which will meet all building setback requirements and lot coverage requirements. The existing lot is consistent with many of the other lots in the neighborhood and will maintain the character of the neighborhood. There are three other lots on Belmont Avenue which are identical in size and are all developed with single family homes. There is no public benefit to denying a variance to allow the last remaining lot to be built on. It will do substantial justice for the property owner.
- 4. If the variance were granted, the values of the surrounding properties would not be diminished because:

  Construction of a new single family dwelling on this lot will enhance the appearance of the property and improve its property value. Vacant properties can become unkempt and over time will hurt the values of adjacent properties. By constructing a new single family home on the lot, the surrounding property values will not be diminished. It will maintain the character of the neighborhood and will match three other lots on the street of the same size.

#### 5. Unnecessary Hardship

- A. Owing to special conditions of the property that distinguish it from other properties in the area, denial of the variance would result in unnecessary hardship because:
  - i. No fair and substantial relationship exists between the general public purposes of the ordinance provision and the specific application of that provision to the property because:

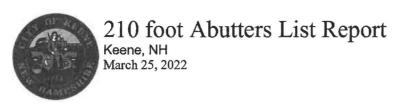
This lot was purchased in 1959 by the Hulslander family. It was a legal building lot at the time. Changes to the zoning ordinances in the 1970's and the 1980's made this lot nonconforming due to lot size, lot frontage and lot width at the building line. This resulted in a special condition which makes it necessary to obtain a variance to allow any building on this lot. This is the last undeveloped lot on the street which

results in a unique condition for this property. Three other lots on the street are identical in size and are fully developed. The proposed new single family dwelling will meet all current building setback requirements and lot coverage requirements. It is served by city water and city sewer. It serves no public purpose to deny the variance when other lots in this neighborhood are the same size and have been built upon.

#### And

- ii. The proposed use is a reasonable one because: This is an area of small single family lots which are served by city water and city sewer. A new single family dwelling on this lot is consistent with the character of the neighborhood and consistent with the purpose of the ordinance. This is a reasonable use because it will meet the building setback requirements and the lot coverage requirements.
- B. Explain how, if the criteria in subparagraph (A) are not established, an unnecessary hardship will be deemed to exist if, and only if, owing to special conditions of the property that distinguish it from other properties in the area, the property cannot be reasonably used in strict conformance with the ordinance, and a variance is therefore necessary to enable a reasonable use of it.

This was a legal, conforming lot when it was created in the 1920's. It became nonconforming due to changes in zoning over the last 100 years. This results in a special condition of this property which results in a variance being necessary to construct a single family home on it. The lot is served by city water and city sewer and can meet all zone dimensional requirements except for the minimum lot size. This proposal matches the character of the neighborhood and is a reasonable use. A variance is required for any use to be added to this lot. To deny the variance results in a taking of this property and a hardship for the owner.



#### Subject Property:

Parcel Number:

598-030-000

CAMA Number:

598-030-000-000-000

Property Address: 0 BELMONT AVE.

Mailing Address: HULSLANDER JOHN B. & JUDITH A.

LIVING TRUST

28 LUCINDA TERR. **KEENE, NH 03431** 

Abutters:

Parcel Number:

598-010-000

CAMA Number:

598-010-000-000-000

Property Address: 18 COLBY ST.

Mailing Address: STOUT CHRISTOPHER S.

18 COLBY ST.

**KEENE, NH 03431** 

Parcel Number: **CAMA Number:**  598-011-000

598-011-000-000-000

Property Address: 20 COLBY ST.

Mailing Address: CLARK WARREN E. CLARK NANCY J.

20 COLBY ST.

**KEENE, NH 03431** 

Parcel Number:

598-012-000

CAMA Number:

598-012-000-000-000

Property Address: 22 COLBY ST.

Mailing Address: MATSON CATHERINE M.

22 COLBY ST.

**KEENE, NH 03431** 

Parcel Number:

598-013-000

CAMA Number:

598-013-000-000-000

Property Address: 24 COLBY ST.

Mailing Address: BECKER SHARRON A.

24 COLBY ST. **KEENE, NH 03431** 

Parcel Number:

598-014-000

CAMA Number:

598-014-000-000-000

Property Address: 26 COLBY ST.

Mailing Address:

RAMIREZ RAUL RAMIREZ JANICE L.

26 COLBY ST.

**KEENE, NH 03431** 

Parcel Number:

598-019-000

CAMA Number:

598-019-000-000-000

Property Address: 27 COLBY ST.

Mailing Address: KELLER VICTORIA L.

27 COLBY ST.

**KEENE. NH 03431** 

Parcel Number:

598-020-000

CAMA Number:

Property Address: 25 COLBY ST.

598-020-000-000-000

Mailing Address:

BARNARD, ROBERT E.

25 COLBY ST.

**KEENE, NH 03431** 

Parcel Number:

598-021-000

**CAMA Number:** 

598-021-000-000-000

Property Address: 23 COLBY ST.

Mailing Address:

LUGO DAVID D. LUGO MEREDITH V.

23 COLBY ST. **KEENE, NH 03431** 

598-022-000

598-023-000-000-000

Parcel Number: CAMA Number:

598-022-000-000-000

Mailing Address: TRUSLOW LUCY G. REVOCABLE TRUST

Property Address: 21 COLBY ST.

**KEENE, NH 03431** 

Parcel Number: CAMA Number:

3/25/2022

598-023-000

Mailing Address:

MORRISON, JANET MARIE MORRISON

SHANNON LEE 19 COLBY ST.

21 COLBY ST.

**KEENE, NH 03431** 



Property Address: 19 COLBY ST.



# 210 foot Abutters List Report

Keene, NH March 25, 2022

Parcel Number:

598-024-000

598-024-000-000-000

CAMA Number:

Property Address: 17 COLBY ST.

Mailing Address: CLARK NORMA D. REVOCABLE TRUST

17 COLBY ST.

**KEENE, NH 03431** 

Parcel Number: CAMA Number: 598-025-000

598-025-000-000-000

Property Address: 15 COLBY ST.

Mailing Address:

MASSUCCO EDWARD A. MASSUCCO

SUSAN

15 COLBY ST. **KEENE, NH 03431** 

Parcel Number: CAMA Number: 598-027-000

598-027-000-000-000

Property Address: 26 BELMONT AVE.

Mailing Address: HAINES ALISHA R.

26 BELMONT AVE. **KEENE, NH 03431** 

Parcel Number: CAMA Number: 598-028-000

598-028-000-000-000 Property Address: 30 BELMONT AVE.

Mailing Address:

HANRAHAN RUTH A.

30 BELMONT AVE. **KEENE, NH 03431** 

Parcel Number: CAMA Number:

Property Address:

598-029-000

598-029-000-000-000

32 BELMONT AVE.

Mailing Address:

FARLEY JAMES M.

32 BELMONT AVE. KEENE, NH 03431-4334

Parcel Number:

598-030-000

CAMA Number:

598-030-000-000-000

Property Address: 0 BELMONT AVE.

Mailing Address: HULSLANDER JOHN B. & JUDITH A.

LIVING TRUST 28 LUCINDA TERR.

**KEENE, NH 03431** 

Parcel Number:

598-031-000

CAMA Number: 598-031-000-000-000

Property Address: 40 BELMONT AVE.

PHAM, NGA Mailing Address:

40 BELMONT AVE.

**KEENE, NH 03431** 

Parcel Number: CAMA Number: 598-032-000

598-032-000-000-000 44 BELMONT AVE. Property Address:

Mailing Address:

SMITH, MEGAN LOUISE 44 BELMONT AVE.

**KEENE. NH 03431** 

Parcel Number:

598-033-000

598-033-000-000-000 CAMA Number: Property Address: 46 BELMONT AVE.

Property Address: 45 BELMONT AVE.

Property Address: 43 BELMONT AVE.

Mailing Address: DAVOLI TAMMY 46 BELMONT AVE.

**KEENE, NH 03431** 

Parcel Number: **CAMA Number:** 

598-035-000

598-035-000-000-000

598-036-000-000-000

Mailing Address: 45 BELMONT AVE. LLC

27 BELMONT AVE. **KEENE, NH 03431** 

Parcel Number: **CAMA Number:**  598-036-000

Mailing Address:

HOPE WILLIAM R. RILEY BRENDA

43 BELMONT AVE.

**KEENE, NH 03431** 

Parcel Number:

598-037-000

Mailing Address: HEARN JEANNE S.

39 BELMONT AVE.

CAMA Number:

3/25/2022

598-037-000-000-000

Property Address: 39 BELMONT AVE.

**KEENE, NH 03431** 



# 210 foot Abutters List Report

Keene, NH March 25, 2022

Parcel Number:

598-038-000

CAMA Number:

598-038-000-000-000 Property Address: 37 BELMONT AVE.

Mailing Address: LUKSEVISH SALLY M.

37 BELMONT AVE. **KEENE, NH 03431** 

Parcel Number:

598-039-000

598-039-000-000-000

CAMA Number: Property Address: 29 BELMONT AVE.

Mailing Address: LACHENAL DENNIS W. LACHENAL

SANDRA M.

29 BELMONT AVE. **KEENE, NH 03431** 

Parcel Number:

598-040-000

CAMA Number: Property Address: 27 BELMONT AVE.

598-040-000-000-000

Mailing Address: HAMILTON MARY C. REV. TRUST

27 BELMONT AVE. **KEENE, NH 03431** 

Parcel Number: CAMA Number: 598-041-000

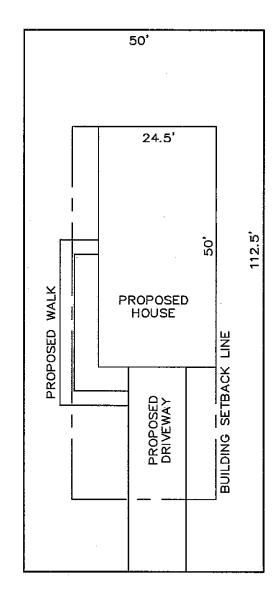
598-041-000-000-000 Property Address: 25 BELMONT AVE.

Mailing Address: JACQUES JEAN-NOEL JACQUES DIANE

25 BELMONT AVE. **KEENE, NH 03431** 



3/25/2022



BELMONT AVENUE

# LOT DATA

ZONING

LOW DENSITY DISTRICT

TAX MAP #

598-030-000

LOT SIZE

5,625 SF±

BUILDING SETBACKS: FRONT SIDE\_

REAR

15' 10' 20'

EXISTING LOT COVERAGE

BUILDING PAVEMENT

TOTAL

0 SF - 0% 0 SF - 0% 0 SF - 0%

PROPOSED LOT COVERAGE BUILDING PAVEMENT/WALK TOTAL

1,225 SF - 21.8% 662 SF - 11.8% 1,887 SF - 33.5%

JOHN B. & JUDITH A. **HULSLANDER LIVING TRUST** 28 LUCINDA TERRACE, KEENE, NH 03431 rickstone
Land Use Consultants, LLC
185 Winchester Street, Keene, NH 03431
Phone: (603) 357-0116

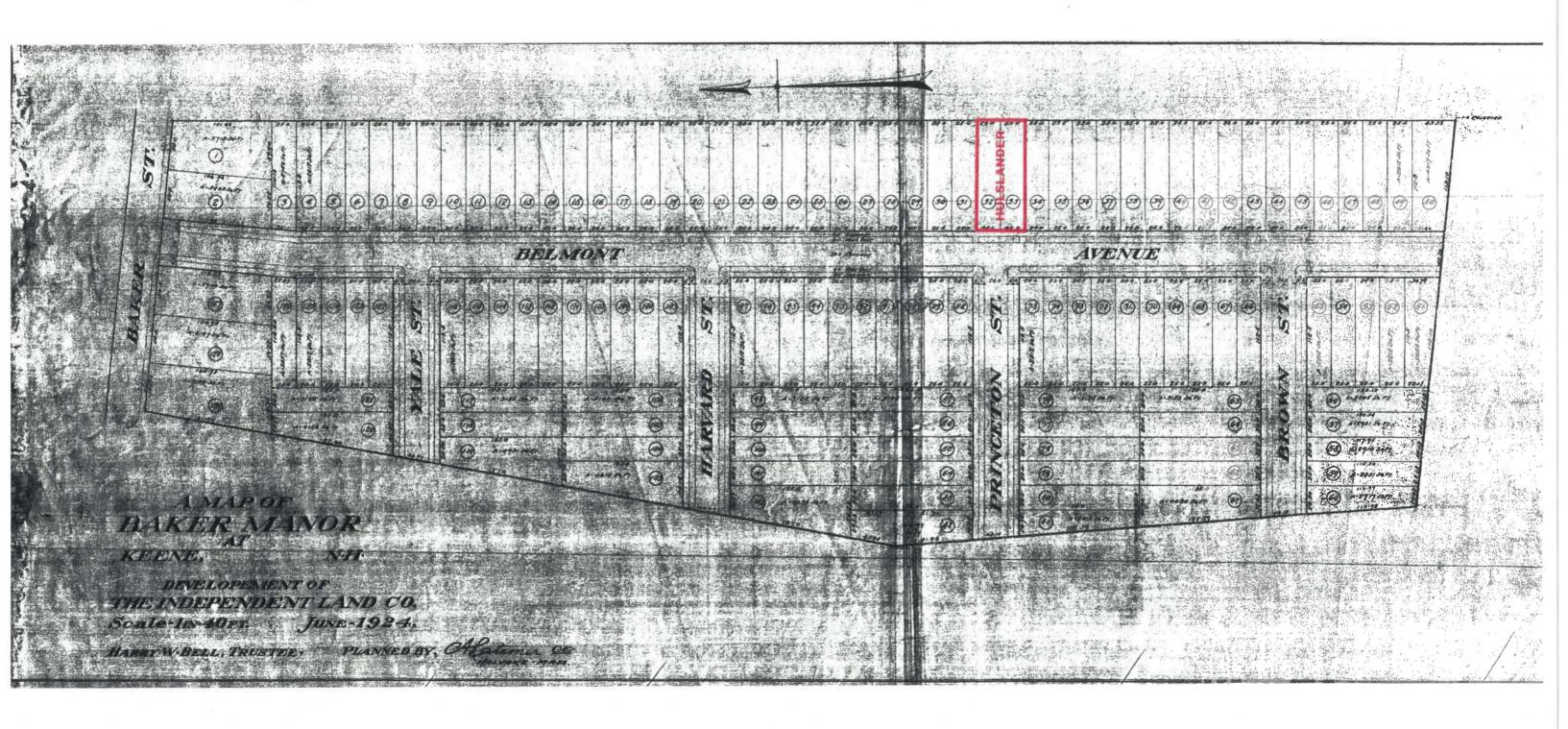
PROPOSED SKETCH O BELMONT AVENUE, KEENE, NH REVISION

SCALE: 1"=20"

APRIL 13, 2022

SK-1





Page intentionally left blank

# 441 MAIN ST. ZBA 22-07



Petitioner requests a personal service establishment in an existing building in the Low Density District where such is use is not permitted per Article 3.3.5 of the Zoning Regulations.



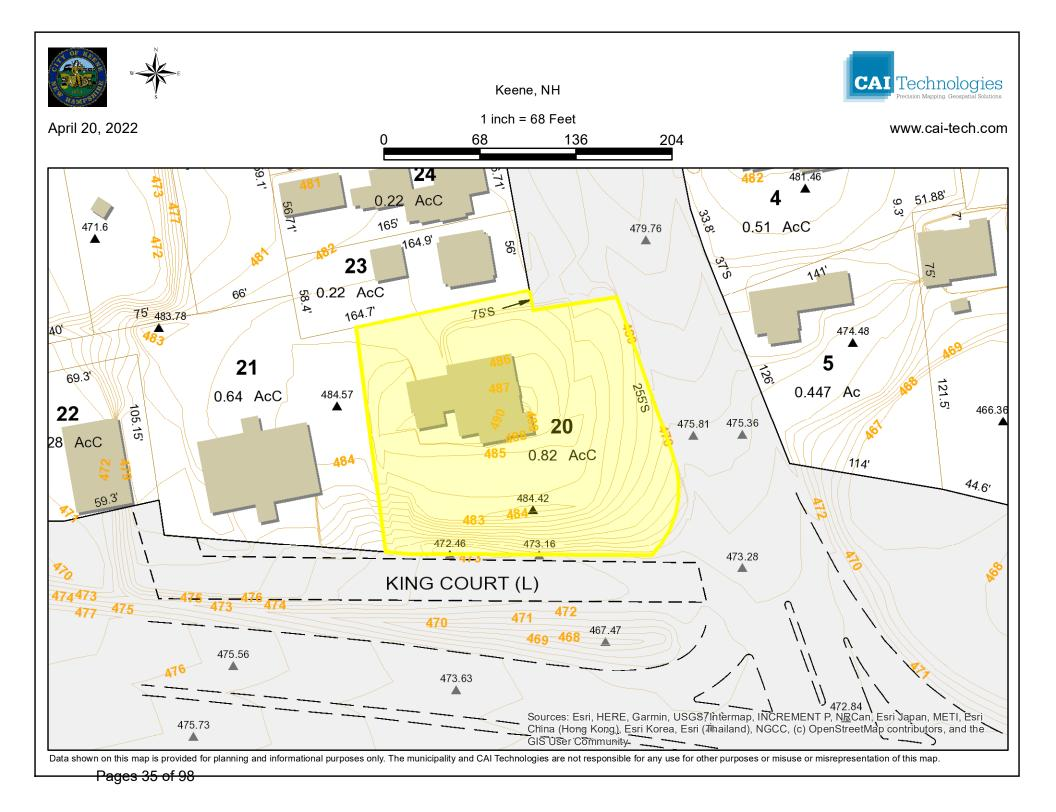
## **NOTICE OF HEARING**

## **ZBA 22-07**

A meeting of the Zoning Board of Adjustment will be held on Monday, May 2, 2022, at 6:30 PM in City Hall Council Chambers, 2<sup>nd</sup> floor, 3 Washington St, Keene, New Hampshire to consider the following petition. Petitioner, White House Group, represented by James Phippard, of Brickstone Land Use Consultants, LLC, requests a Variance for property located at 441 Main St., Keene, Tax Map #112-020-000-000 that is in the Low Density District. The Petitioner requests a Variance to permit a personal service establishment in an existing building in the Low Density District where a personal service establishment is not a permitted use per, Chapter 100, Article 3.3.5 of the Zoning Regulations.

This application is available for public review in the Community Development Department at City Hall, 3 Washington Street, Keene, NH 03431 between the hours of 8:00 am and 4:30 pm. or online at <a href="https://keenenh.gov/zoning-board-adjustment">https://keenenh.gov/zoning-board-adjustment</a>

Corinne Marcou, Zoning Clerk Notice issuance date April 21, 2022



# City of Keene, NH

# Zoning Board of Adjustment Variance Application



If you have questions on how to complete this form, please call: (603) 352-5440 or email: communitydevelopment@keenenh.gov

SECTION 1: CONTACT INFORMATION
I hereby certify that I am the owner, applicant, or the authorized agent of the owner of the property upon which this appeal is sought and that all information provided by me is true under penalty of law. If applicant or authorized agent, a signed notification from the property
owner is required.
OWNER / APPLICANT
NAME/COMPANY: White House Group
MAILING ADDRESS: 441 Main Street Keene NH 03431
PHONE:
EMAIL:
SIGNATURE:
PRINTED NAME: J. R. COUGHLIN
APPLICANT (if different than Owner/Applicant)
NAME/COMPANY: SAME
MAILING ADDRESS:
PHONE:
EMAIL:
SIGNATURE:
PRINTED NAME: J. R. COUGHLIN
AUTHORIZED AGENT (if different than Owner/Applicant)
NAME/COMPANY: James Phippard/ Brickstone Land Use Consultants
MAILING ADDRESS: 185 Winchester St Keen NH 03431
PHONE: 603 357-0116
EMAIL: brickstone@ne.rr.com
SIGNATURE: Pares P. Be
PRINTED NAME: James Phippard

**SECTION 2: PROPERTY INFORMATION** 

Property Address: 441 Main street

Tax Map Parcel Number: 112-020-000-000

Zoning District: Low Density

Lot Dimensions: Front: 120'+/- Rear: 153'+/- Side: 200'+/- Side: 175'+/-

Lot Area: Acres: 0.82 Ac +/- Square Feet: 35719.20 +/-

% of Lot Covered by Structures (buildings, garages, pools, decks, etc): Existing: 11

% of Impervious Coverage (structures plus driveways and/or parking areas, etc): Existing: 36 Proposed: 36

Present Use: Offices

Proposed Use: Offices

### **SECTION 3: WRITTEN NARRATIVE**

Article 25.5.4.A.: Describe the property location, owner of the subject property, and explain the purpose and effect of, and justification for, the proposed variance.

### **SECTION 4: APPLICANTION CRITERIA**

of the Zoning Regulations to permit:

1. Granting the variance would	using additional shee to the public intere	

Page 3 of 9

A Variance is requested from Article (s)

2. If the variance were granted, the	spirit of the ordinance	e would be observed	because:	
			,	
3. Granting the variance would do s	ubstantial justice beca	ause:	LEVERTICE IN	

	he surrounding properties would not be diminished because:
5. Unnecessary Hardship	
	ty that distinguish it from other properties in the area, denial of
i. No fair and substantial relationship exis	ts between the general public purposes of the ordinance provi
sion and the specific application of tha	t provision to the property pecause:

and ii. The proposed use is a reasonable one be	ecause:	
		2
B. Explain how, if the criterial in subparagraph deemed to exist if and only if, owing to spen		nguish it from other
and a variance is therefore necessary to en		with the ordinance,

#### PROPERTY ADDRESS 441 Main Street

#### APPLICATION FOR A VARIANCE

 A variance is requested from Section (s) 3.3.5 of the Land Development Code of the Keene Zoning Ordinance to permit: A personal service establishment in an existing building in the Low Density District where a personal service establishment is not a permitted use.

Background: 441 Main Street is an existing 5000+ sf building constructed in 1880 as a large single family home. The building was converted to professional office space in 1984 when a variance was granted to allow professional office use in the Low Density district. The variance restricted the office uses to low intensity professional offices such as attorneys, doctors, architects, engineers, accountants, insurance agents, and the Coughlin Real Estate office. Specifically excluded from the permitted uses were higher intensity uses such as travel agents and beauty salons.

This request is to allow an esthetician (a personal service establishment) to occupy an office suite at 441 Main Street which is in the Low Density District. The esthetician would be a sole proprietor business with no employees. They will operate by appointment only with no walk-in service.

#### DESCRIBE BRIEFLY YOUR RESPONSE TO EACH CONDITION:

- 1. Granting the Variance would not be contrary to the public interest because:

  Since the pandemic started, it has been impossible to maintain adequate occupancy in the existing office spaces in the building at 441 Main Street. It is in the public interest to allow a professional business to occupy a professional office suite in this existing building. The proposed use would be very low intensity as required by the variance granted in 1984. As a sole proprietor with no employees and service by appointment only, an esthetician will not create excess traffic, excess noise, or create a nuisance in the neighborhood. An empty office building would not serve the public interest. Granting the variance will allow a licensed professional to occupy space in this building, thereby helping to preserve the property value at this important gateway location.
- 2. If the variance were granted, the spirit of the ordinance would be observed because: The spirit of the ordinance in this case is best defined by the conditions in the variance granted back in 1984. That variance allowed professional offices which are low intensity uses, thus protecting the character of the neighborhood and the interests of the adjacent properties. A sole proprietor who is a licensed professional and working by appointment only meets the intent of the variance for this site.

- 3. Granting the variance would do substantial justice because: When the pandemic started in 2020, this building became vacant except for the office of the property owner. The counsellors and therapists who previously occupied the building learned that they could provide their services from home and no longer needed an office space. Granting a variance to allow a licensed professional, a sole proprietor who works by appointment only, meets the spirit of the original variance as a low intensity use. It will have no significant impact on abutters or on the general public. Granting the variance will do substantial justice for the owner.
- 4. If the variance were granted, the values of the surrounding properties would not be diminished because: The proposed use would be by a licensed professional who is a sole proprietor and is open by appointment only. It will not generate excess traffic, excess noise, or cause a disturbance to neighbors. All activities will be conducted inside the building. Granting the variance will help the owner to maintain occupancy in his building and thereby help him to maintain his property value. This will help to maintain other property values in the neighborhood.

#### 5. Unnecessary Hardship

- A. Owing to special conditions of the property that distinguish it from other properties in the area, denial of the variance would result in unnecessary hardship because:
  - i. No fair and substantial relationship exists between the general public purposes of the ordinance provision and the specific application of that provision to the property because:

This is an existing building with over 5000 sf of living area plus an existing basement space which brings the total building size to over 7000 sf. This is extremely large for a single family home. In 1984 the ZBA recognized this as a special condition of the property and granted a variance to allow low intensity professional offices in the existing building. At that time professional offices were generally understood to be a licensed professional who would typically operate by appointment only with little or no walk-in business. Over the years, businesses have changed and the way they do business has changed. As a result, the City has adopted new definitions to better address and identify individual businesses.

In 2021 the revised Land Development Code in Keene was adopted and included new definitions such as a "personal service establishment". Staff has determined that an esthetician falls under that definition. This definition includes hair salons, laundromats, nail salons, barber shops and tatoo parlors among others. But the definition does not distinguish between a small, one person business, operating by appointment only and a larger multi-person salon or spa.

When the previous variance was granted for this property, it restricted the uses to be low intensity office uses. The proposed use is a sole proprietor, licensed professional who operates by appointment only. This is a low intensity use. It is not fair or reasonable to consider this use the same as a multi-person salon or other business use.

Denial of the variance in this case would result in an unnecessary hardship to the owner.

#### And

#### ii. The proposed use is a reasonable one because:

The proposed use by a licensed esthetician as a sole proprietor and operating by appointment only is a very low intensity use and complies with the variance restrictions approved back in 1984. It will not result in excessive traffic, excessive noise, and will not disturb the surrounding properties. This is a reasonable use for this property.

B. Explain how, if the criteria in subparagraph (A) are not established, an unnecessary hardship will be deemed to exist if, and only if, owing to special conditions of the property that distinguish it from other properties in the area, the property cannot be reasonably used in strict conformance with the ordinance, and a variance is therefore necessary to enable a reasonable use of it.

This property is operating under an existing variance which was granted in 1984. The variance restricted the permitted office uses to be low intensity uses which would not significantly affect the surrounding properties. This is a special condition for this property. Due to the pandemic and to changes in the business world the previous office uses in the building no longer need a physical office space to operate. The building has been mostly vacant for the past two years. A variance is necessary to allow a new business use, an esthetician, to operate at this location. A licensed esthetician operating as a sole proprietor and doing business by appointment only complies with the spirit of the variance restriction. This is a reasonable use for this property and a variance is necessary to allow this use.

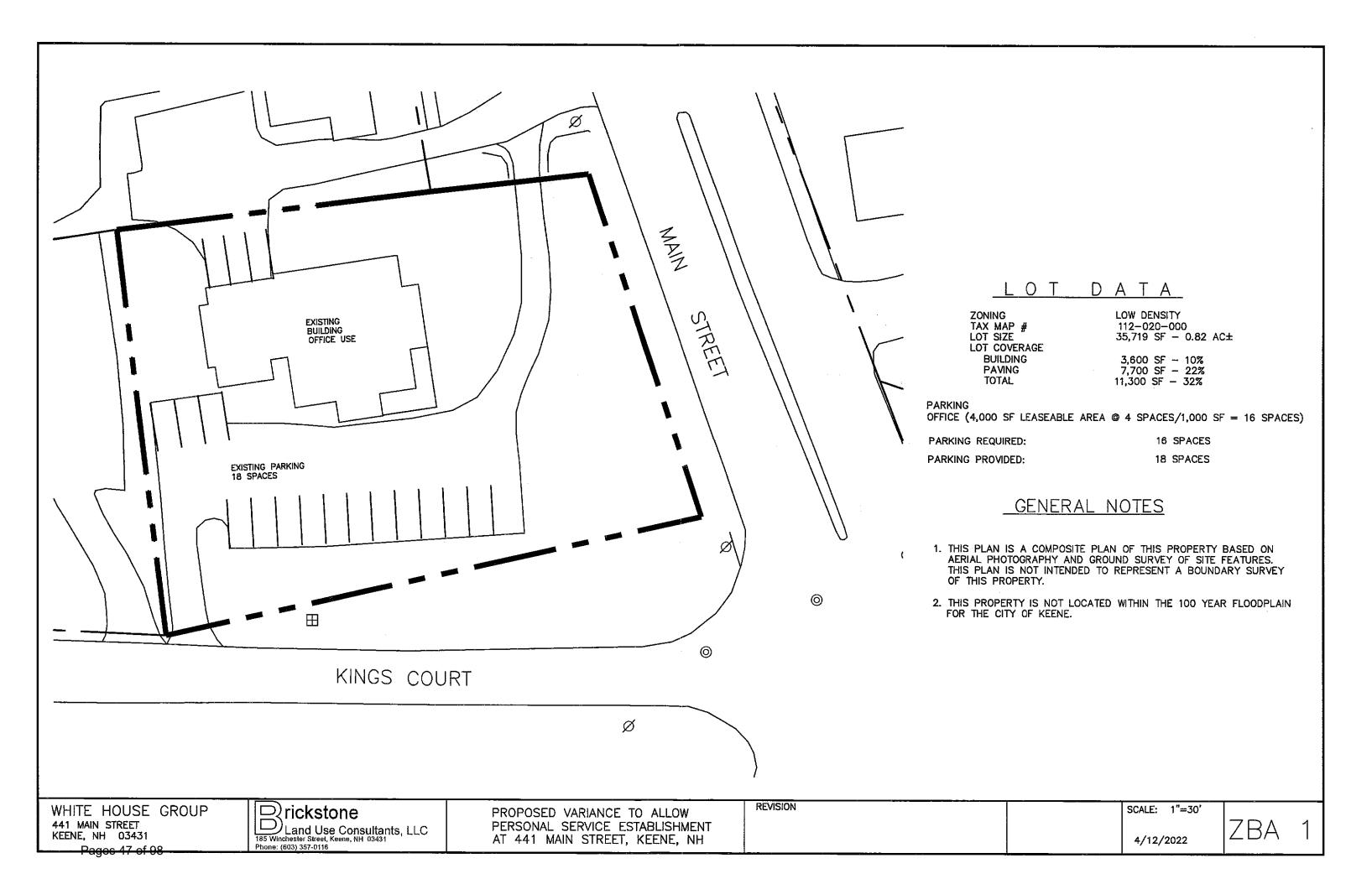
### **NOTICE LIST**

This template can be used to record the name, mailing address, street address, and tax map parcel (TMP) # for each party that is required to be noticed as part of an application.

OWNER NAME	MAILING ADDRESS	STREET ADDRESS (If different from mailing address)	TAX MAP PARCEL (TMP) #
White House Group	441 Main St Keene NH 03431		112-020-000-000-000
SuzanneC Burbank	41 Boston PL Keene NH 03431		112-002-000-000-000
SS Bakers Realty Co LLC	428 Main St Keene NH 03431		112-004-000-000-000
Beauregard Family Rev Trust	127 Washington St Keene NH 03431	440 Main Street	112-005-000-000-000
Monroe Muffler Brake Inc	6920 Pointe Iverness Way Suite 301 Fort Wayne IN 46804	492 Main St	112-007-000-000-000
L&G Realty Trust	1187 Main St Tewksbury MA 01876	11 Sheridan Ave	112-009-000-000-000
Global Montello Group Corp	15 Northeast Ind Rd Branford CT 06405	501 Main Street	112-010-00-000-000
Bakke Realty & Mgt CO	6 Prospect Hill Rd Spofford NH 03462	11 King Court	112-021-000-000-000
A Team Holdings LLC	145 Wright Rd Mendon VT 05701	15 King Court	112-022-000-000-000
Xanthopoulos Semela Living Trust	297 Marlboro St Keene NH 03431	431 Main St	112-023-000-000-000
Stephen L & Lynda Rogers	425 Main St Keene NH 03431		112-024-000-000-000
Janice R D'Alessio Living Trust	PO Box 1806 Keene NH 03431	419 Main St	112-025-000-000-000
Travis A Drapeau	20 Appleton St Keene NH 03431		112-026-000-000-000
Edward H Letourneau Jr	22 Appleton St Keene NH 03431		112-027-000-000-000
University Sys of NH Keene State College	229 Main St Keene NH 03431	28 Appleton St	112-028-000-000-000
State of NH	PO Box 483 Concord NH 03301	0 Martell Ct	112-045-000-000-000
Timothy P Sampson& Karrie Kalich	420 Main St		594-080-000-000-000
David Hinderaker & Anna Hinderaker	3804 Ruskin St Houston TX 77005	409 Main St	594-081-000-000-000
Brickstone Land Use Consultants	185 Winchester St Keene NH 03431		

### CONDITIONS TO BE ATTACHED TO 441 MAIN STREET VARIANCE

- 1. There will be no signs on Main Street other than address or directional signs.
- 2. There will be no change in the exterior residential character of the building.
  - 3. There will be no parking on the north side of the building.
- 4. There will be no use of the driveway between 431 Main Street and 441 Main Street except for oil deliveries.
- shall be broadly interpreted to include tow traffic intensity uses such as insurance. provided the occupants are low intensity uses such uses including but not limited to a Horneys, architects engineers, doctors, insurance agents dentists, accordinates and the real estate of the owner but excluding such traffic generating uses such as training such beating salous etc.



Page intentionally left blank

# 210-222 WEST ST. ZBA 22-08



Petitioner requests a multifamily dwelling with five residential units where residential units are not a permitted use in the Commerce District per Table 8-1 of the Zoning Regulations.



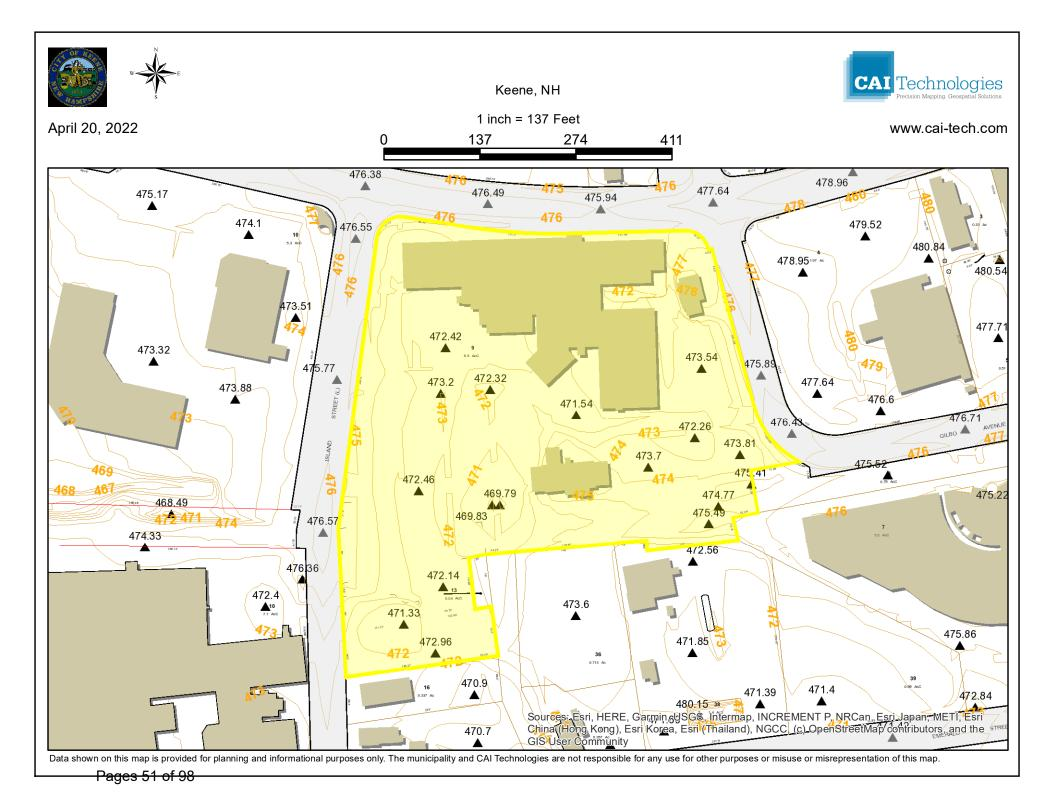
### **NOTICE OF HEARING**

### **ZBA 22-08**

A meeting of the Zoning Board of Adjustment will be held on Monday, May 2, 2022, at 6:30 PM in City Hall Council Chambers, 2<sup>nd</sup> floor, 3 Washington St, Keene, New Hampshire to consider the following petition. Petitioner, Brady Sullivan Keene Properties, LLC of 670 North Commercial St., Manchester, NH, represented by Amy Sanders of Fuss and O'Neill of 50 Commercial Street, Manchester, NH, requests a Variance for property located at 210-222 West St, Keene, Tax Map #576-009-000-000 that is in the Commerce District. The Petitioner requests a Variance to permit a multifamily dwelling with five residential units where residential uses are not a permitted use in the Commerce District per Chapter 100, Table 8-1 Permitted Principal Uses by Zoning District of the Zoning Regulations.

This application is available for public review in the Community Development Department at City Hall, 3 Washington Street, Keene, NH 03431 between the hours of 8:00 am and 4:30 pm. or online at <a href="https://keenenh.gov/zoning-board-adjustment">https://keenenh.gov/zoning-board-adjustment</a>

Corinne Marcou, Zoning Clerk
Notice issuance date April 21, 2022





## NOTICE OF DECISION Decmeber 5, 2016

### **ZONING BOARD OF ADJUSTMENT**

**CASE NUMBER:** 

ZBA 16-47

**Property Address:** 

210 West Street

Zone:

Commerce District

Owner:

Brady Sullivan Keene Properties, LLC

Petitioner:

Christopher Lewis, NCARB

You are hereby notified that the request for a Variance for property located at 210 West Street, Keene, which is in the Commerce District and based upon the record and which is incorporated by reference has been approved 4-1. This is to permit an addition to the existing uses, to allow multi-family residential apartment/condominiums up to 90 units in the existing historic mill buildings per Section 102-542 of the Zoning Ordinance.

**Conditions:** 

Corinne Marcou, Clerk

Carmillaren

**NOTE:** Any person affected has a right to appeal this Decision. If you wish to appeal, you must act within thirty-(30) days of the date of this notice. The necessary first step, before any appeal may be taken to the Courts, is to apply to the Board of Adjustment for a rehearing. The motion for rehearing must set forth all the grounds on which you will be base your appeal. See New Hampshire Statutes, RSA Chapter 677, for details.

### City of Keene, NH

### Zoning Board of Adjustment Variance Application



For Office U	lse On	ly:	_
Case No. Z	BA	22-0	
Date Filled_	4/1	5/22	2
Rec'd By (	in	1	
Page	of_	10	
Rev'd by			

If you have questions on how to complete this form, please call: (603) 352-5440 or email: communitydevelopment@keenenh.gov

SECTION 1: CONTACT INFORMATION
I hereby certify that I am the owner, applicant, or the authorized agent of the owner of the property upon which this appeal is sought and that all information provided by me is true under penalty of law. If applicant or authorized agent, a signed notification from the property
owner is required.
OWNER / APPLICANT
NAME/COMPANY: Brady Sullivan Keene Properties, LLC
MAILING ADDRESS: 670 North Commercial Street, Manchester, NH 03103
PHONE: (603) 231-1240
EMAIL: bkelley@bradysulliyan.com
SIGNATURE: January Jan
PRINTED NAME: Benjamin Kelley
APPLICANT (if different than Owner/Applicant)
NAME/COMPANY:
MAILING ADDRESS:
PHONE:
EMAIL:
SIGNATURE:
PRINTED NAME:
AUTHORIZED AGENT (if different than Owner/Applicant)
NAME/COMPANY: Amy Sanders, Fuss and O'Neill
MAILING ADDRESS: 50 Commercial Street, Manchester, NH 03101
PHONE: 603-668-8223 x 2141
EMAIL: asanders@fando.com
SIGNATURE: anglody
PRINTED NAME: Amy Sanders

### SECTION 2: PROPERTY INFORMATION

Property Address: 210-222 West Street

Tax Map Parcel Number: 576-009

Zoning District: Commerce

Lot Dimensions: Front: See plan Rear: see plan Side: see plan Side: see plan

Lot Area: Acres: 6.5 Square Feet: 281,798

% of Lot Covered by Structures (buildings, garages, pools, decks, etc): Existing: 58,885 Proposed: 58,885

% of Impervious Coverage (structures plus driveways and/or parking areas, etc): Existing: 75 Proposed: 75

Present Use: Casino

Proposed Use: 5 Residential Apartments Units

#### **SECTION 3: WRITTEN NARRATIVE**

Article 25.5.4.A.: Describe the property location, owner of the subject property, and explain the purpose and effect of, and justification for, the proposed variance.

The property is located at 210-222 West Street, between Island Street and Gilbo Avenue and is owned by Brady Sullivan Keene Properties, LLC. The property contains the Colony Mill Marketplace which includes 89 residential apartment units and a restaurant. There are three additional buildings, which include a multi-tenant building, which is under construction, a bank and a casino. The proposed variance seeks to change the use of the casino building and permit a multi-family dwelling with five residential apartment units.

The intent is to convert the existing building to residential units with no major exterior building changes or additions. Since the site already includes 89 residential apartment units, the addition of five more units within the existing casino structure, will have no impact on the functionality, feel or aesthetics of the site. Additionally, there is adequate parking existing on site to accommodate the additional residential units.

Permitting the residential units is justified as there is a continuous need for housing and this variance will assist in filling that need.

### **SECTION 4: APPLICANTION CRITERIA**

A Variance is requested from Article (s) Table 8-1	of the Zoning Regulations to permit:
A multifamily dwelling with 5 residential units.	
Briefly describe your responses to each criteria, using o	additional sheets if necessary:
1. Granting the variance would not be contrary to the	public interest because:
converted to residential units it helps to achieve o housing within a conveniently located area. Addit	demand. By permitting the existing building to be ne of the master plan goals by providing additional ionally, the existing Colony Mill Marketplace building, units, so the residential use is compatible with the

2. If the variance were granted, the spirit of the ordinance would be observed because:
Converting the existing building into residential units will create additional housing opportunities in a convenient location that is adjacent to a recreational trail and walking distance to various business and downtown. These all meet the spirit and intent of the ordinance and goals of the master plan.
3. Granting the variance would do substantial justice because:
The variance will allow for additional residential housing units, which is a greatly needed in the City of Keene. The residential housing units will be developed consistent with the City's Master Plan as they will be developed within an existing structure, are conveniently located and promotes a walkable community.

4. If the variance were granted, the values of the surrounding properties would not be diminished because:
Converting the existing building into residential housing units will not alter the overall appearance of the exterior of the building. It also will not require construction of additional paved parking, as there is more than adequate parking available on the property. The character and overall feel of the property will not change if the variance is granted, therefore it will have no impact to surrounding properties.
5. Unnecessary Hardship A. Owing to special conditions of the property that distinguish it from other properties in the area, denial of the variance would result in unnecessary hardship because: <ol> <li>No fair and substantial relationship exists between the general public purposes of the ordinance provision and the specific application of that provision to the property because:</li> </ol>
The surrounding area can support and benefit from an increase in residential housing units. The surrounding area includes various businesses,recreation, and cultural opportunities for residents to work, play, shop and dine.

II. The proposed	use is a reasonable one be	ecause:		
There is a shortage	of housing in Keene and		de for additional housing units tion for living.	
deemed to exist properties in th	t if and only if, owing to sp e area, the property canno	oh (A) are not established, an usecial conditions of the propertot be reasonably used in strict nable a reasonable use of it.		
				41



Keene, NH April 08, 2022

#### Subject Property:

Parcel Number:

576-009-000

CAMA Number:

576-009-000-000-000

Property Address: 210-222 WEST ST.

Mailing Address:

Mailing Address:

**BRADY SULLIVAN KEENE PROPERTIES** 

LLC

670 NORTH COMMERCIAL ST. MANCHESTER, NH 03103

Abutters:

Parcel Number:

576-004-000

CAMA Number:

Parcel Number:

CAMA Number:

576-004-000-000-000

576-006-000-000-000

Property Address: 194 WEST ST.

576-006-000

Property Address: 00FF GILBO AVE.

Mailing Address:

149 EMERALD STREET OWNER LLC

C/O LEXINGTON REALTY

BANK OF NEW HAMPSHIRE

10-380 WELLINGTON ST.

INTERNATIONAL LLC 911 EAST COUNTY

LONDON ONTARIO CANADA, N6A 5B5

LINE RD. SUITE 206 LAKEWOOD, NJ 08701

Parcel Number:

576-007-000

CAMA Number:

576-007-000-000-000

Property Address: 149 EMERALD ST.

Mailing Address:

149 EMERALD STREET OWNER LLC

455 TARRYTOWN RD. SUITE 1526

WHITE PLAINS, NY 10607

Parcel Number:

576-010-000

CAMA Number:

576-010-000-000-000

Property Address: 268 WEST ST.

Mailing Address:

Mailing Address:

Mailing Address:

Mailing Address:

KIRITSY LLC 73 TUCKER RIDGE CT.

CITY OF KEENE

3 WASHINGTON ST.

**KEENE, NH 03431** 

MASCOMA BANK

**KEENE, NH 03431** 

255 WEST ST.

HILTON HEAD ISLAND, SC 29926-2770

Parcel Number:

576-011-000

CAMA Number:

576-011-000-000-000

Property Address: 273 WEST ST.

Parcel Number: CAMA Number: 576-012-000

576-012-000-000-000

Property Address: 255 WEST ST.

Parcel Number:

576-013-000

CAMA Number:

576-013-000-000-000

Property Address: 219 WEST ST.

SUMMIT DISTRIBUTING LLC

240 MECHANIC ST.

LEBANON, NH 03766

Parcel Number:

576-017-000

**CAMA Number:** 

576-017-000-000-000

576-018-000-000-000

Property Address:

9 ASHUELOT ST.

Mailing Address:

SKIPITARIS GEORGE

9 ASHUELOT ST. **KEENE, NH 03431** 

Parcel Number:

576-018-000

CAMA Number: Property Address:

189 WEST ST.

Mailing Address:

S.S. BAKER'S REALTY CO LLC

428 MAIN ST.

**KEENE, NH 03431** 

Parcel Number:

577-034-000

**CAMA Number:** 

Mailing Address:

CITY OF KEENE

3 WASHINGTON ST. **KEENE, NH 03431** 

Property Address: 0 ISLAND ST.

577-034-000-000-000

www.cai-tech.com Data shown on this report is provided for planning and informational purposes only. The municipality and CAI Technologies are not responsible for any use for other purposes or misuse or misrepresentation of this report.

Page 1 of 4

4/8/2022



Keene, NH April 08, 2022

Parcel Number:

583-010-000

CAMA Number:

583-010-000-001-031

Property Address:

69 ISLAND ST. #22

583-010-000

Parcel Number: CAMA Number:

583-010-000-001-03J

583-010-000-001-04B

583-010-000-001-05A

583-010-000-001-05B

583-010-000-001-06A

583-010-000-001-06B

583-010-000-001-06C

583-010-000-001-07A

583-013-000-000-000

Property Address: 69 ISLAND ST.

583-010-000

583-010-000

583-010-000

583-010-000

583-010-000

583-010-000

583-010-000

583-013-000

583-016-000

Parcel Number:

583-010-000 583-010-000-001-03K

CAMA Number: Property Address:

69 ISLAND ST.

Parcel Number: CAMA Number:

Property Address: 69 ISLAND ST. #8

Parcel Number:

**CAMA Number:** 

Property Address: 69 ISLAND ST. #10

Parcel Number:

CAMA Number:

Property Address: 69 ISLAND ST. #11

Parcel Number:

CAMA Number:

Property Address: 69 ISLAND ST. #12

Parcel Number:

CAMA Number: Property Address: 69 ISLAND ST. #13

Parcel Number: CAMA Number:

Property Address: 69 ISLAND ST. #14

Parcel Number: CAMA Number:

Property Address: 69 ISLAND ST. #15

Parcel Number:

**CAMA Number:** Property Address: 0 ISLAND ST.

Parcel Number: **CAMA Number:** 

4/8/2022

583-016-000-000-000 Property Address: 70 ISLAND ST.

Mailing Address:

KEENE ISLAND HOLDINGS LLC

170 HOYT ST.

BROOKLYN, NY 11217

Mailing Address:

KEENE ISLAND HOLDINGS LLC 170 HOYT ST.

**BROOKLYN, NY 11217** 

Mailing Address:

KEENE ISLAND HOLDINGS LLC

170 HOYT ST. **BROOKLYN, NY 11217** 

170 HOYT ST.

BROOKLYN, NY 11217

**BROOKLYN, NY 11217** 

**BROOKLYN, NY 11217** 

**BROOKLYN, NY 11217** 

**BROOKLYN, NY 11217** 

BROOKLYN, NY 11217

Mailing Address:

**BROOKLYN, NY 11217** 

Mailing Address: **PSNH** PO BOX 270

HARTFORD, CT 06141-0270

Mailing Address:

70 ISLAND STREET LLC 100 DARLING RD. **KEENE. NH 03431** 



Keene, NH April 08, 2022

Parcel Number:

583-010-000

CAMA Number:

583-010-000-000-000

Property Address: 0 ISLAND ST.

Parcel Number:

583-010-000

CAMA Number: Property Address: 69 ISLAND ST. #18

583-010-000-001-008

Parcel Number: CAMA Number: 583-010-000

Property Address: 69 ISLAND ST. #1

583-010-000-001-01A

Parcel Number:

583-010-000

**CAMA Number:** Property Address: 69 ISLAND ST. #3

583-010-000-001-02A

Parcel Number:

583-010-000

CAMA Number:

583-010-000-001-03A

Property Address: 69 ISLAND ST. #23

Parcel Number:

583-010-000

CAMA Number: 583-010-000-001-03B Property Address: 69 ISLAND ST. #24

Parcel Number:

583-010-000

CAMA Number: 583-010-000-001-03C Property Address: 69 ISLAND ST. #5

Parcel Number:

583-010-000

CAMA Number: 583-010-000-001-03D Property Address: 69 ISLAND ST. #25

Parcel Number:

583-010-000

CAMA Number: 583-010-000-001-03E 69 ISLAND ST. #26

Property Address:

583-010-000

Parcel Number: CAMA Number: 583-010-000-001-03F Property Address: 69 ISLAND ST. #19

Parcel Number:

583-010-000

CAMA Number: 583-010-000-001-03G Property Address: 69 ISLAND ST. #20

Parcel Number:

4/8/2022

583-010-000

CAMA Number: 583-010-000-001-03H Property Address: 69 ISLAND ST. #21

Mailing Address: ISLAND MILL REALTY GROUP

PO BOX 1060 **KEENE, NH 03431** 

Mailing Address:

**DEWITT CLINTON REAL ESTATE LLC** 

50 ACREBROOK RD. **KEENE, NH 03431** 

Mailing Address:

KEENE RELATED LLC

170 HOYT ST.

BROOKLYN, NY 11217

Mailing Address:

DENTAL HEALTH WORKS OF CHESHIRE

COUNTY INC 69V ISLAND ST. 2B **KEENE, NH 03431** 

Mailing Address:

NOBLE DENTAL PROPERTIES LLC

327 COURT ST. **KEENE, NH 03431** 

Mailing Address:

NOBLE DENTAL PROPERTIES LLC

327 COURT ST. **KEENE, NH 03431** 

Mailing Address:

JRG REALTY PARTNERSHIP

69 ISLAND ST. KEENE, NH 03431

Mailing Address:

KEENE ISLAND HOLDINGS LLC

170 HOYT ST.

BROOKLYN, NY 11217

Mailing Address:

KEENE ISLAND HOLDINGS LLC

170 HOYT ST.

BROOKLYN, NY 11217

Mailing Address:

KEENE ISLAND HOLDINGS LLC

170 HOYT ST.

**BROOKLYN, NY 11217** 

Mailing Address:

KEENE ISLAND HOLDINGS LLC

170 HOYT ST.

**BROOKLYN, NY 11217** 

Mailing Address:

KEENE ISLAND HOLDINGS LLC

170 HOYT ST.

**BROOKLYN, NY 11217** 



www.cai-tech.com

Data shown on this report is provided for planning and informational purposes only. The municipality and CAI Technologies are not responsible for any use for other purposes or misuse or misrepresentation of this report.

Abutters List Report - Keene, NH

Page 2 of 4



Keene, NH April 08, 2022

Parcel Number:

583-017-000

CAMA Number:

583-017-000-000-000

Property Address:

76 ISLAND ST.

Mailing Address: SAVAGE, MATTHEW H. PROCTOR

JASMINE M.

27 TRAILVIEW DR.

GILFORD, NH 03249

Parcel Number: CAMA Number: 583-018-000

583-018-000-000-000

Property Address:

0 ISLAND ST.

Mailing Address:

**PSNH** PO BOX 270

HARTFORD, CT 06141-0270

Parcel Number:

583-036-000

**CAMA Number:** Property Address:

583-036-000-000-000

227 EMERALD ST.

Mailing Address:

**PSNH** 

**PO BOX 270** 

HARTFORD, CT 06141-0270

Parcel Number:

583-037-000

CAMA Number:

583-037-000-000-000

Property Address: 227 EMERALD ST.

Mailing Address:

**PSNH** PO BOX 270

HARTFORD, CT 06141-0270

Parcel Number: **CAMA Number:**  583-037-000

583-037-000-001-000

Property Address: 0 EMERALD ST.

Mailing Address:

**PSNH** 

PO BOX 270 HARTFORD, CT 06141-0270

Parcel Number:

583-038-000

CAMA Number: 583-038-000-000-000 Property Address: 207 EMERALD ST.

Mailing Address:

KEENE PROPANE CORPORATION

262 CENTRAL PARK WEST APT. 8B

NEW YORK, NY 10024

Parcel Number:

583-038-000

CAMA Number:

583-038-000-UTL-000

Property Address: 207 EMERALD ST.

Mailing Address:

LIBERTY UTILITIES (ENERGYNORTH

NATURAL GAS) CORP ATTN ACCOUNTS

**PAYABLE** 

15 BUTTRICK RD

LONDONDERRY, NH 03053

Parcel Number:

583-039-000

CAMA Number: Property Address: 0 EMERALD ST.

583-039-000-000-000

Mailing Address:

149 EMERALD STREET OWNER LLC

C/O LEXINGTON REALTY

INTERNATIONAL LLC 911 EAST COUNTY

LINE RD. SUITE 206 LAKEWOOD, NJ 08701

Abutters List Report - Keene, NH

4/8/2022

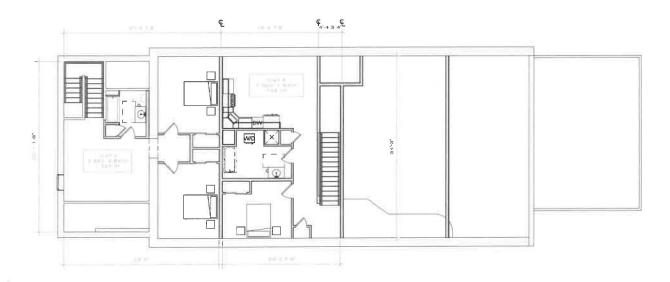




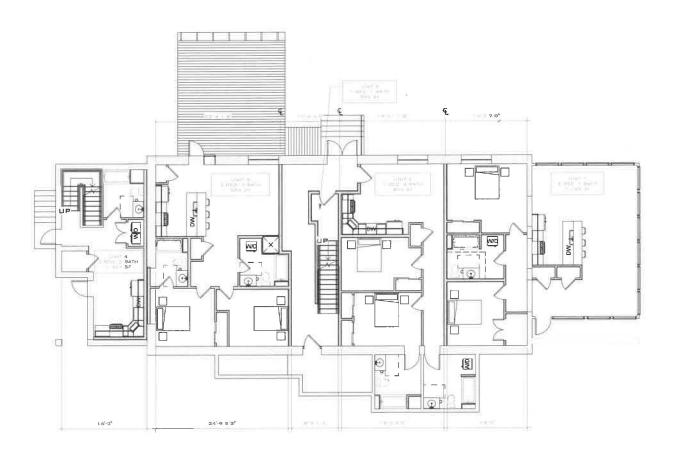








## PROPOSED 2ND FLOOR 2 PLAN 1/8" = 1'-0"



PROPOSED 1ST FLOOR

PLAN

1/8" = 1'-0"

WEST STREET, KEENE NH COLONY MILL PROPOSED FLOOR PLAN

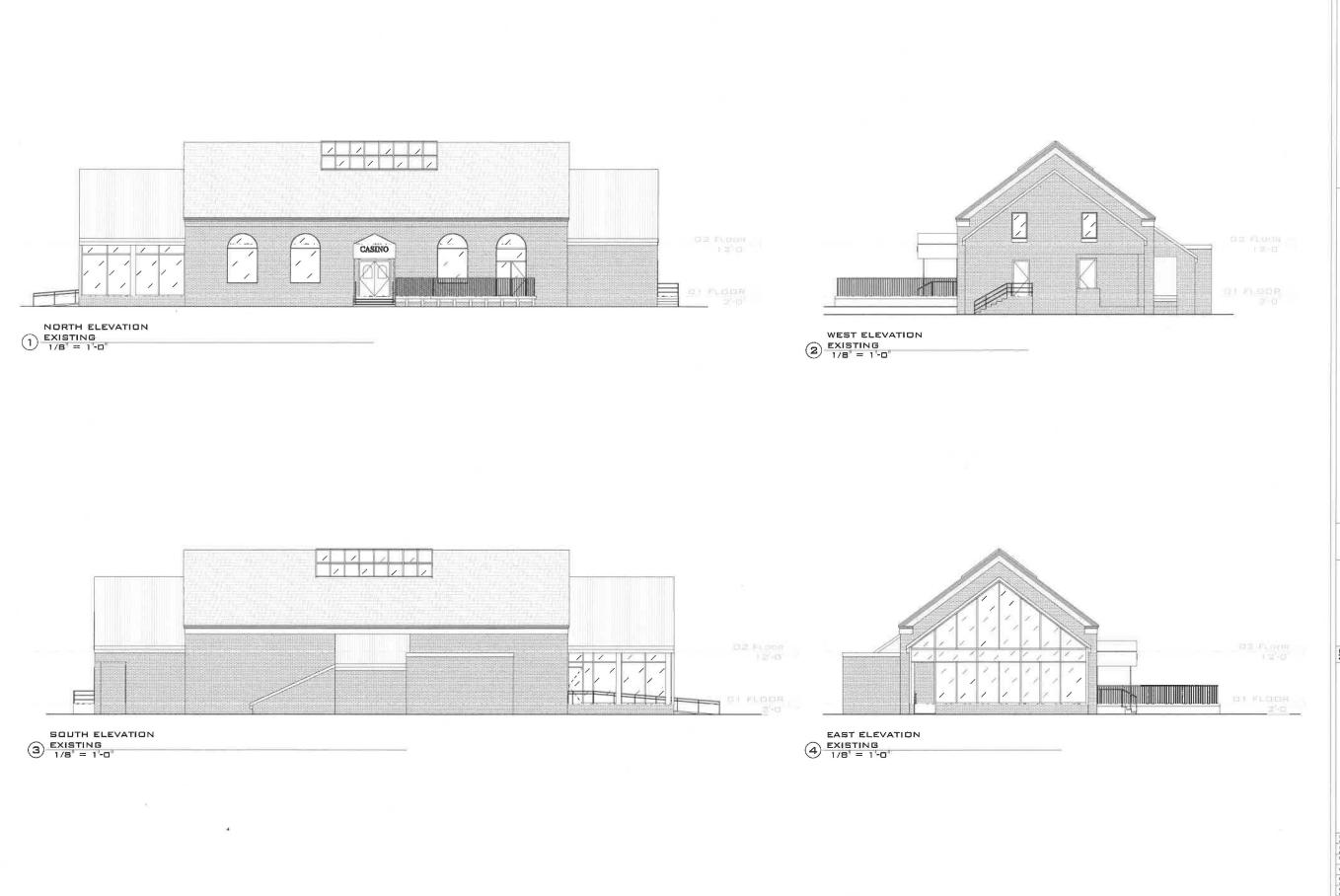
SHEET ISSUE DATE: 02/25/22 C

A1-1

1/8" = 1"-0" N

BRADY SULLIVAN

0' 4' 8' 16' Pages 68 of 98



KEENE Σ ET, STRE COLONY WEST N N N

DATE

ELEVATIONS

PROJECT ISSUE DATE

SHEET ISSUE
DATE: D4/12/22

PROJECT NO PROJECT NUMBER

1\8, = 1,-0, 4 π

# 136 HASTINGS AVE. ZBA 22-09



Petitioner requests a rear and side setbacks to 6 ft where 20 ft is required for the rear and 10 ft is required for the side per Article 3.3.2 of the Zoning Regulations. to install an above ground pool.



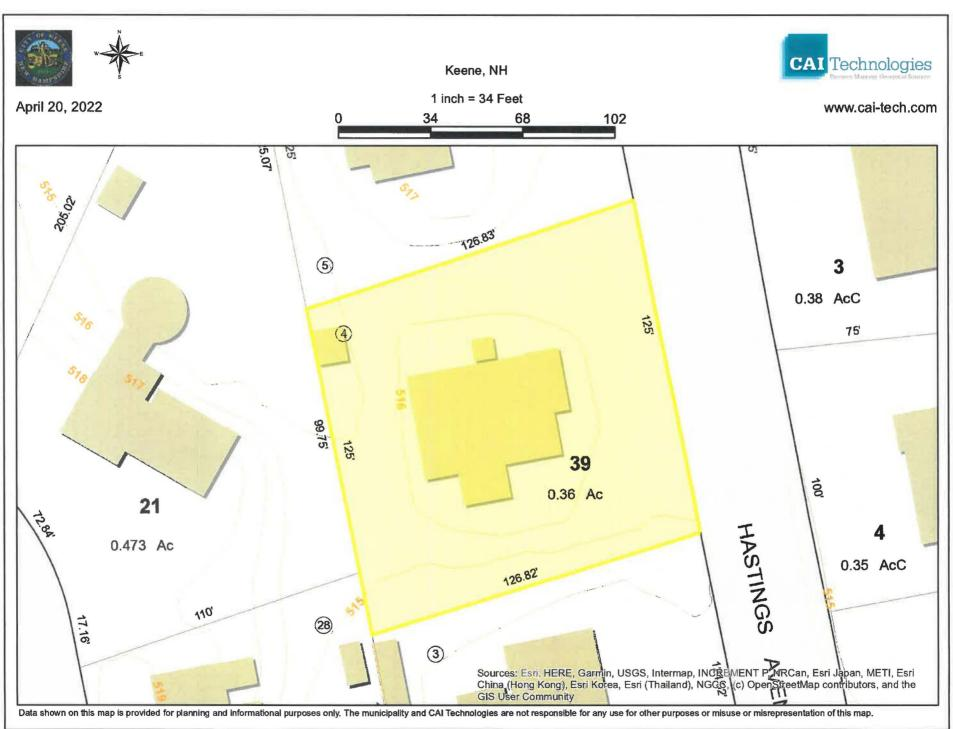
### **NOTICE OF HEARING**

### **ZBA 22-09**

A meeting of the Zoning Board of Adjustment will be held on Monday, May 2, 2022, at 6:30 PM in City Hall Council Chambers, 2<sup>nd</sup> floor, 3 Washington St, Keene, New Hampshire to consider the following petition. Petitioners, Scoff and Kerry Bachynski of 136 Hastings Ave., Keene, requests a Variance for property located at 136 Hastings Ave., Tax Map #523-039-000-000-000 that is in the Low Density District. The Petitioners request a Variance to permit both the rear and side setbacks to six feet where 20 feet is required for the rear and 10 feet is required for the side setbacks in order to install an 18 foot above ground swimming pool, per Chapter 100, Article 3.3.2 of the Zoning Regulations.

This application is available for public review in the Community Development Department at City Hall, 3 Washington Street, Keene, NH 03431 between the hours of 8:00 am and 4:30 pm. or online at https://keenenh.gov/zoning-board-adjustment

Corinne Marcou, Zoning Clerk Notice issuance date April 21, 2022



Pages 72 of 98

# City of Keene, NH

# Zoning Board of Adjustment Variance Application



For Case						19
Date	e Fil	led_	41	6	51	22
Rec'	d B	<u>ر</u>	LA	1		
Page	e		o	f_	L	1
Rev	d b	y				

If you have questions on how to complete this form, please call: (603) 352-5440 or email: communitydevelopment@keenenh.gov

SECTION 1: CONTACT INFORMATION
I hereby certify that I am the owner, applicant, or the authorized agent of the owner of the property upon which this appeal is sought and that all information provided by me is true under penalty of law. If applicant or authorized agent, a signed notification from the property owner is required.
OWNER / APPLICANT
NAME/COMPANY: Scott & Kerry Bachynski
MAILING ADDRESS: 136 Hastings Ave Keene, NH 03431
PHONE: 603-209-5600
EMAIL: kerry926@hotmail.com
SIGNATURE: Kuyben
PRINTED NAME: Kerry Bachynski
APPLICANT (if different than Owner/Applicant)
NAME/COMPANY:
MAILING ADDRESS:
PHONE:
EMAIL:
SIGNATURE:
PRINTED NAME:
AUTHORIZED AGENT (if different than Owner/Applicant)
NAME/COMPANY:
MAILING ADDRESS:
PHONE:
EMAIL:
SIGNATURE:
PRINTED NAME:

#### **SECTION 2: PROPERTY INFORMATION**

Property Address: 136 Hastings Ave

Tax Map Parcel Number: 523-039-000

Zoning District: Zoning Districts

Lot Dimensions: Front: 125'

Rear:125'

Side: 126.83'

Side: 126.82'

Lot Area: Acres: .36

Square Feet: 15719sf

% of Lot Covered by Structures (buildings, garages, pools, decks, etc): Existing: 2364sf/15% Proposed: 2619sf/17%

% of Impervious Coverage (structures plus driveways and/or parking areas, etc): Existing:

Proposed:n/a

Present Use: single family dwelling

Proposed Use: single family dwelling

#### **SECTION 3: WRITTEN NARRATIVE**

Article 25.5.4.A.: Describe the property location, owner of the subject property, and explain the purpose and effect of, and justification for, the proposed variance.

136 Hastings Ave is a 1512sf single family dwelling on a .36 acre lot. Scott and Kerry Bachynski purchased the property in 2017.

Several exteriors improvements have recently been made to the property including the addition of 6' vinyl privacy fencing, a new metal shingle style roof, tree removal, general landscaping.

The owners plan to install an 18' above ground swimming pool within the fenced portion of the yard.

The current minimum setback for this zone is 20' rear and 10' side.

The house is set back within the lot, with a rear yard space of just 33' from the exterior wall to the property line.

Water and sewer lines on the right side of the lot prevent installation of a pool in that area.

The only space that a swimming pool could feasibly be installed is the rear left corner of the lot. The yard slopes away from the house more substantially in this area.

The owners are proposing a variance to both the rear and side setback to 6' specifically for the swimming pool.

## **SECTION 4: APPLICANTION CRITERIA**

A Variance is requested from Article (s)

of the Zoning Regulations to permit:

3.3.2

Minimum rear setback 20'

Minimum side setback 10'

Requesting variance for both to 6' to allow 18' above grand swimming pool to be installed further away from the house.

Briefly describe your responses to each criteria, using additional sheets if necessary:

briefly describe your responses to each criteria, using duditional sheets if necessary.
1. Granting the variance would not be contrary to the public interest because:
The variance requested would not alter the property value of the abutters.

2. If the variance were granted, the spirit of the ordinance would be observed because:
As the yard surrounding the proposed pool location is fully sectioned off by 6' privacy fencing, it will have no visual or other impact that the setbacks are designed to preserve.
The visual of other impact that the setbacks are designed to preserve.
3. Granting the variance would do substantial justice because:
Granting the variance will cause no harm to the general public or abutters.  The pool installation and use will comply with all requirements imposed by proper building permit and city
Granting the variance will cause no harm to the general public or abutters.
Granting the variance will cause no harm to the general public or abutters.  The pool installation and use will comply with all requirements imposed by proper building permit and city
Granting the variance will cause no harm to the general public or abutters.  The pool installation and use will comply with all requirements imposed by proper building permit and city
Granting the variance will cause no harm to the general public or abutters.  The pool installation and use will comply with all requirements imposed by proper building permit and city
Granting the variance will cause no harm to the general public or abutters.  The pool installation and use will comply with all requirements imposed by proper building permit and city
Granting the variance will cause no harm to the general public or abutters.  The pool installation and use will comply with all requirements imposed by proper building permit and city
Granting the variance will cause no harm to the general public or abutters.  The pool installation and use will comply with all requirements imposed by proper building permit and city
Granting the variance will cause no harm to the general public or abutters.  The pool installation and use will comply with all requirements imposed by proper building permit and city

4. If the variance were granted, the values of the surrounding properties would not be diminished because:
Granting the variance will not diminish surrounding property values. This lot is in a desirable residential area that attracts mainly families.
This property has had multiple recent exterior improvements including repainting, 6' vinyl privacy fencing, a new metal shingle roof, tree removal and landscaping.
<ul> <li>5. Unnecessary Hardship         <ul> <li>A. Owing to special conditions of the property that distinguish it from other properties in the area, denial of the variance would result in unnecessary hardship because:</li></ul></li></ul>
This lot is unique in several aspects.  First, the house is set back within the lot, with a rear yard space of just 33' from the exterior wall to the
Water and sewer lines on the right side of the lot prevent installation of a pool in that area. The only space that a swimming pool could feasibly be installed is the rear left corner of the lot. The yard slopes away from the house more substantially in this area. Given the current setback, the owners would need to pay considerably more to level the space closer to the house. In addition, the visual and practical appeal would increase if the pool could be installed with the proposed variances. If installed closer to the house and therefore higher on the slope, the pool would actually be more visable to the abutters.

Page 5 of 9

Pages 77 of 98

and ii. The proposed use is a reasonable one because:
The proposed use is a reasonable one because it will allow the owners to continue to improve the property, thereby increasing the value of the property.
B. Explain how, if the criterial in subparagraph (A) are not established, an unnecessary hardship will be deemed to exist if and only if, owing to special conditions of the property that distinguish it from other properties in the area, the property cannot be reasonably used in strict conformance with the ordinance, and a variance is therefore necessary to enable a reasonable use of it.

# City of Keene, NH

# **Zoning Board of Adjustment Certified Notice List**



For Office U	se Only:
Case No.	10.121
Date Filled	
Rec'd By	
Page	of
Rev'd by	

If you have questions on how to complete an application, please call: (603) 352-5440 or email: communitydevelopment@keenenh.gov

#### 25.2.4 PUBLIC NOTICE

The submittal requirements for Public Notices are outlined further in Article 25.2 of the Land Development Code

Article 25.2.4.A.1: When a mailed notice is required, the applicant shall submit 2 sets of mailing labels for each abutter or

person entitled to such notice in accordance with state law or the City code of Ordinances, and a mailing fee equal to the cost of the current United States Postal Service Certified Mail rate, at the time of application submission, unless otherwise specified in the Land Development Code.

Article 25.2.4.A.2: The appropriate review authority, or their designee, shall be responsible for issuing the mailed notice. Article 25.2.4.A.3: The mailed notice shall include, at a minimum, the date, time, place and purpose of such public hearing; the names of the applicant and property owner; and the address of the subject property. Such information shall be current to within 10 days of application submittal.

Article 25.2.4.A.4: The mailed notice shall be sent to the address used for mailing local property tax bills, which may be obtained from the City of Keene Assessing Department.

Article 25.2.4.A.5: The required timeframe for issuing mailed notice is specified in Table 25-2. This timeframe shall not include the day such notice is postmarked or the day of the public hearing or pubic meeting at which the application is first considered.

#### **NOTICE LIST & MAILING LABELS**

A notice list and two sets of mailing labels identifying any parties that require notice as part of the application process, will be submitted. Such information shall be current to within 10 days of application submittal. Per NH RSA 676:7(I)(a), and Article 25 of the Land Development Code, the following parties must be noticed by verified mail no less than five days prior to the scheduled meeting:

- Property owner
- Applicant and, if appropriate, authorized agent
- All owners of property located within 200 feet of the subject parcel as well all owners of property that directly abuts and/ or is directly across the street or stream from the subject parcel
- Holders of conservation, preservation, or agricultural preservation restrictions

The Notice List shall include the following:

- Property owner's name
- Property owner's mailing address
- Street address, if different from mailing address
- Property tax map parcel (TMP) number

The mailing labels shall include the following:

Property owner's name

Property owner's mailing address

Property tax map parcel (TMP) number

The City of Keene's <u>GIS Database</u> (axisgis.com/keenenh/) can be used to generate a Notice List and mailing labels. Instructions for creating these can be found following this link <u>Notice List Instructions</u> or on the <u>Zoning Board of Adjustment</u> page on the City website, under *ZBA Applications*.

#### **CERTIFY ACCURACY**

By signing below, you are certifying that the submitted notice list is accurate and true to the best of your ability and that per **Article 25.2.4.A.3**, the notice list is current to within 10 days of the application submittal.

Kerry Bachynski

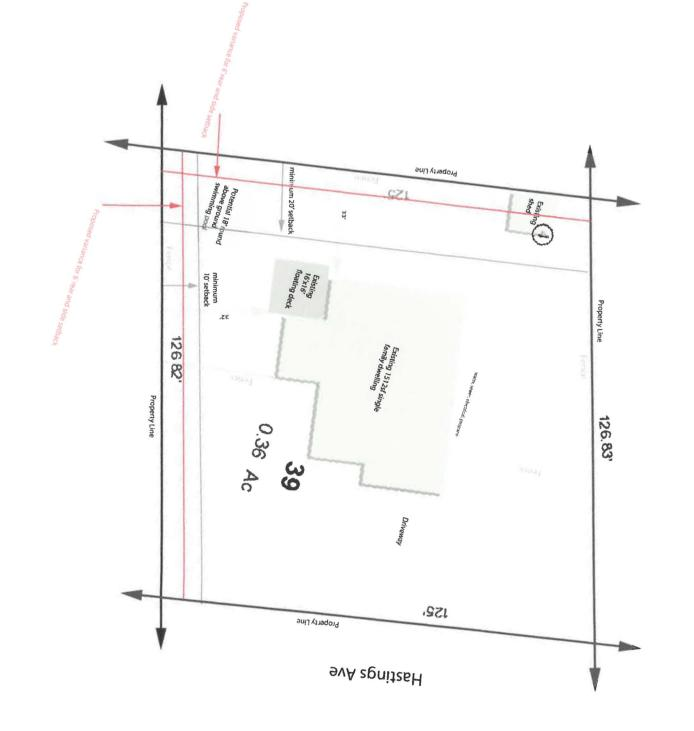
April 14th, 2022

**Print Name** 

Date

Signature

Pages 79 of 98



136 Hastings Avenue Parcel Number: 523-039-000









#### **Subject Property:**

Parcel Number:

523-039-000

CAMA Number:

523-039-000-000-000

Property Address: 136 HASTINGS AVE.

Mailing Address: BACHYNSKI, SCOTT D. BACHYNSKI

KERRY A.

136 HASTINGS AVE. **KEENE, NH 03431** 

Abutters:

Parcel Number:

523-001-000

CAMA Number:

523-001-000-000-000

Property Address: 130 SUMMIT RD.

Mailing Address: CHURCH OF JESUS CHRIST OF

LATTER-DAY SAINTS

50 E. NORTH TEMPLE ST. RM. 2225 TAX

DIVISION, 22ND FL.

SALT LAKE CITY, UT 84150-0022

Parcel Number:

523-002-000

CAMA Number:

523-002-000-000-000

Property Address: 0 HASTINGS AVE.

Mailing Address:

**PSNH** 

PO BOX 270

HARTFORD, CT 06141-0270

Parcel Number:

523-003-000

CAMA Number:

523-003-000-000-000

Property Address: 139 HASTINGS AVE.

Mailing Address:

VINCENT GEORGE L. & MARY C. REV.

TRUST

139 HASTINGS AVE. **KEENE, NH 03431** 

Parcel Number:

523-004-000

CAMA Number:

523-004-000-000-000 Property Address: 137 HASTINGS AVE.

Mailing Address:

LAPLANTE CLIFFORD A. 137 HASTINGS AVE.

**KEENE, NH 03431** 

Parcel Number:

523-005-000

CAMA Number:

523-005-000-000-000 Property Address: 131 HASTINGS AVE. Mailing Address:

MCBETH LOUIS MCBETH LINDA K.

117 WELLS HIGHLANDS WELLS, ME 04090-5133

Parcel Number:

523-006-000

CAMA Number:

523-006-000-000-000

Property Address: 127 HASTINGS AVE.

Mailing Address:

SIERACKI CYNTHIA M. REV. TRUST

127 HASTINGS AVE. **KEENE, NH 03431** 

Parcel Number:

523-020-000

CAMA Number:

523-020-000-000-000

Property Address: 19 EVANS CIR.

Mailing Address:

MEIKLEJOHN ANNE G. REV TRUST

ANNE G. MEIKLEJOHN TRUSTEE 19

EVANS CIR.

**KEENE, NH 03431** 

Parcel Number:

523-021-000

CAMA Number: Property Address: 17 EVANS CIR.

523-021-000-000-000

Mailing Address: SANSONE JOHN J. SANSONE

MARGARET M. 17 EVANS CIR. **KEENE, NH 03431** 

Parcel Number:

523-022-000

CAMA Number:

523-022-000-000-000 Property Address: 11 EVANS CIR.

Mailing Address: BROWN FAMILY REV. TRUST

11 EVANS CIR. **KEENE, NH 03431** 

Parcel Number:

523-023-000

MELLISH ROBERT MELLISH BARBARA

9 EVANS CIR.

CAMA Number: Property Address: 9 EVANS CIR.

4/14/2022

523-023-000-000-000

Mailing Address:

**KEENE, NH 03431** 



# 200 foot Abutters List Report

Keene, NH April 14, 2022

Parcel Number:

523-024-000

**CAMA Number:** 

523-024-000-000-000

Property Address: 5 EVANS CIR.

523-026-000

Parcel Number: CAMA Number:

523-026-000-000-000

Property Address: 10 EVANS CIR.

523-027-000

Parcel Number: CAMA Number:

523-027-000-000-000

Property Address: 14 EVANS CIR.

Parcel Number:

523-028-000

CAMA Number:

523-028-000-000-000

Property Address: 22 EVANS CIR.

Parcel Number:

523-037-000

CAMA Number:

523-037-000-000-000 Property Address: 126 HASTINGS AVE.

Parcel Number:

523-038-000

CAMA Number:

523-038-000-000-000

Property Address: 130 HASTINGS AVE.

Parcel Number:

523-040-000

**CAMA Number:** 

523-040-000-000-000 Property Address: 142 HASTINGS AVE.

Mailing Address: GALLANT, SCOTT GALLANT ROBIN L.

5 EVANS CIR.

**KEENE, NH 03431** 

Mailing Address:

MOORE, MACKENZIE T.

10 EVANS CIR.

**KEENE, NH 03431** 

Mailing Address: HAUSER COBY S. HAUSER KATHERINE

14 EVANS CIR. **KEENE, NH 03431** 

Mailing Address:

BAUER MARY A. 22 EVANS CIR.

**KEENE, NH 03431** 

Mailing Address:

LANG, ARTHUR P. LANG KRISTINA A.

126 HASTINGS AVE. **KEENE, NH 03431** 

Mailing Address:

SPAULDING, DUNCAN 130 HASTINGS AVE.

**KEENE, NH 03431** 

Mailing Address:

BERNTSEN, SUSAN A.

142 HASTINGS AVE. **KEENE, NH 03431** 

Page intentionally left blank

# 146 ARMORY ST. ZBA 22-10



Petitioner requests to install a proper driveway with one foot from the property line instead of the minimum of three fee per Article 9.3.2 of the Zoning Regulations.



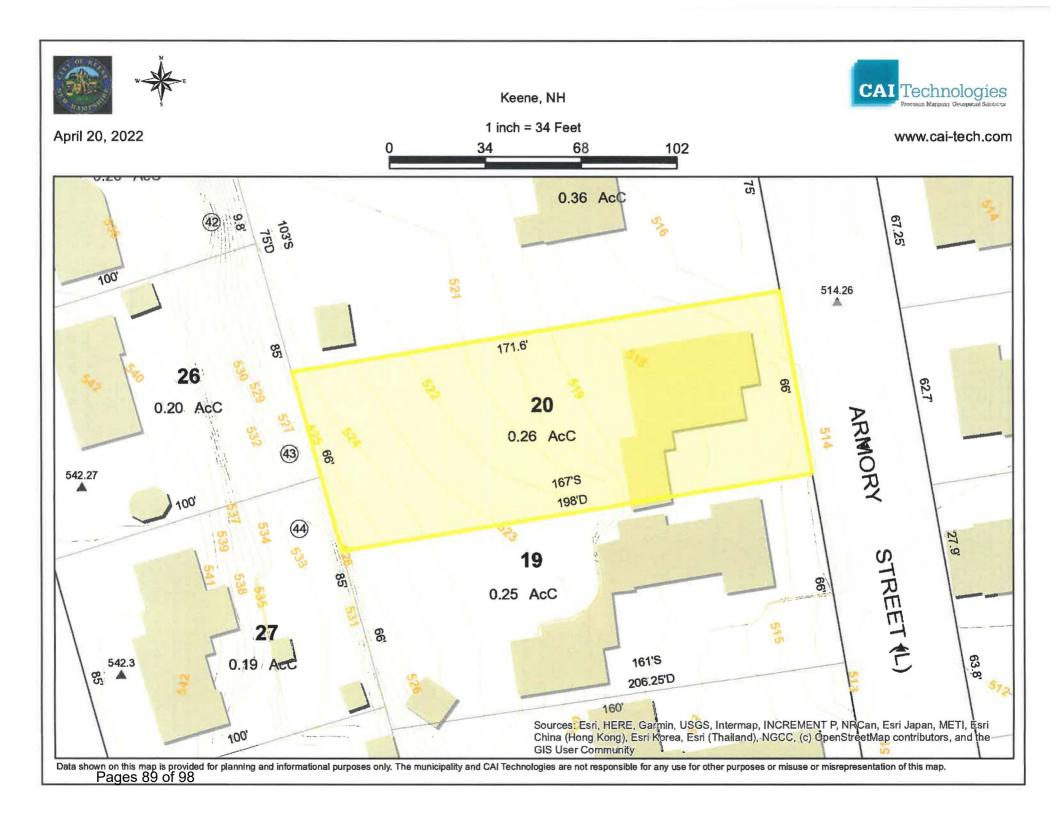
## **NOTICE OF HEARING**

### **ZBA 22-10**

A meeting of the Zoning Board of Adjustment will be held on Monday, May 2, 2022, at 6:30 PM in City Hall Council Chambers, 2<sup>nd</sup> floor, 3 Washington St, Keene, New Hampshire to consider the following petition. Petitioner, Steve Sweeney of 146 Armory St., Keene, requests a Variance for property located at 146 Armory St., Tax Map #529-020-000-000 that is in the Low Density District. The Petitioner request a Variance to permit the installation of a proper driveway with one foot from the property line instead of the minimum of three feet, per Chapter 100, Article 9.3.2 of the Zoning Regulations.

This application is available for public review in the Community Development Department at City Hall, 3 Washington Street, Keene, NH 03431 between the hours of 8:00 am and 4:30 pm. or online at https://keenenh.gov/zoning-board-adjustment

Corinne Marcou, Zoning Clerk Notice issuance date April 21, 2022



City of Keene, NH

# **Zoning Board of Adjustment Variance Application**



For Office Use Only:
Case No. 7/3A 22-10
Date Filled 4115 122
Rec'd By Culd
Page \_\_\_\_\_\_ of \_\_\_\_\_
Rev'd by \_\_\_\_\_

If you have questions on how to complete this form, please call: (603) 352-5440 or email: communitydevelopment@keenenh.gov

that all information provided by me is true under penalty of law. If applicant or authorized agent, a signed notification from the property owner is required.
OWNER / APPLICANT
NAME/COMPANY: Steven Supericy
MAILING ADDRESS: 146 Armory St Keene NH 03431
PHONE: 603 - 767 - 3573
EMAIL: Stewardb; 146@ my fair pint. Net
SIGNATURE:
PRINTED NAME: Steven Every
APPLICANT (if different than Owner/Applicant)
NAME/COMPANY:
MAILING ADDRESS:
PHÔNE:
EMAIL:
SIGNATURE:
PRINTED NAME:
AUTHORIZED AGENT (if different than Owner/Applicant)
NAME/COMPANY:
MAILING ADDRESS:
PHONE:
EMAIL:
SIGNATURE:
PRINTED NAME:

**SECTION 1: CONTACT INFORMATION** 

#### **SECTION 2: PROPERTY INFORMATION**

**Property Address:** 146 Armory St

Tax Map Parcel Number:

Zoning Districts Zoning Districts

Lot Dimensions: Front: 66

Rear: 66

Side: 171.6

Side:

1675 198'D

Lot Area: Acres:

· 26

Square Feet: 11 154

% of Lot Covered by Structures (buildings, garages, pools, decks, etc): Existing:

17.61

Proposed:

12.61

% of Impervious Coverage (structures plus driveways and/or parking areas, etc): Existing: 26.89

Proposed: 28.89

Present Use: Drive Way

Proposed Use: Drive Way

### **SECTION 3: WRITTEN NARRATIVE**

Article 25.5.4.A.: Describe the property location, owner of the subject property, and explain the purpose and effect of, and justification for, the proposed variance.

Residential property Located 5 house's from North st toward Fuller School on the Left side of street. Owned by Stern + Billiejo Sweeney amers are secting a variance to put a better suited ground covering for drive way. The variance is to put the driving 1' dos to property line instead of the recomended 3'.

#### **SECTION 4: APPLICANTION CRITERIA**

A Variance is requested from Article (s) 9.3.2 of the Zoning Regulations to permit:

Instalation La proper drueway with I toot from property line instead of the minimum of 3 teet

Briefly describe your responses to each criteria, using additional sheets if necessary:

## 1. Granting the variance would not be contrary to the public interest because:

the other properties don't have to park on the Street. The variance would allow more usable driveway by allowing vehiculs to park closer to the property line and a little forther from the house allowing better access to both sides of the vehicul and allowing better maintnance of the driveway. Attention for

Pages 92 of 98

2. If the variance were gi		Park I am a second Park and a second		CONTRACT FRANCISCO CONTRACTOR OF THE PERSON AND ADDRESS OF THE PERSON ADDRESS OF THE PERSON AND ADDRESS OF THE PERSON ADDRESS OF THE PERSON ADDRESS OF THE PERSON ADDRESS OF T
7 If the variance were di	rantod the chirit (	at the ordinance	a mould be	ahcarvad haralica:
Z. II LIIE Varialice Wele El		**		

other drivings are layed out in the same fastion along the street. The driveways between 145+149 are approximately one foot from the property 1, nrs.

## 3. Granting the variance would do substantial justice because:

It would allow vehicles not to be purked on the side of the road allowing more room for navigation and a clearer sight line down the road for other drivers and allowing easier plowing or Armory street during winter months.

Drop off for Foller school is along Armory street directly in front or our house, during pick up and drop off for the school the road is down to one lane. Having our vehicals parked on the side of our home would allow for the street to be more passable during these

times.

4, If the variance were granted, the values of the surrounding properties would not be diminished because:

It won't have any regative effect on the surrounding properties

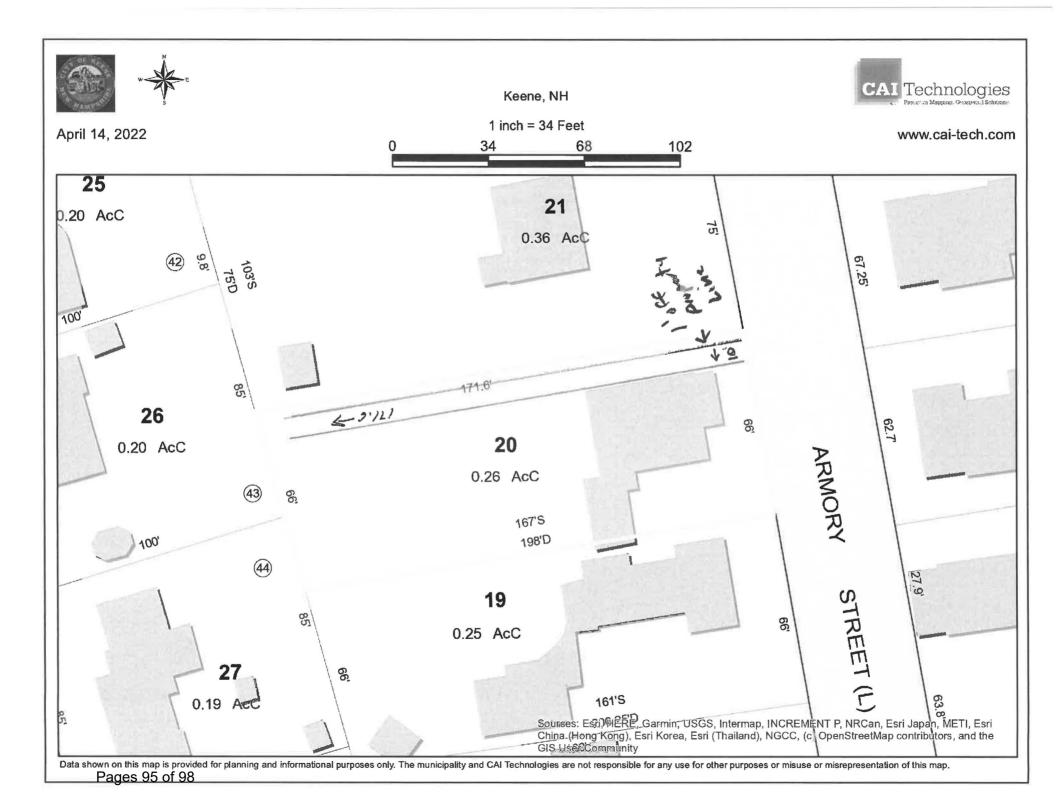
because it won't improd on any property. It would allow for uniformaty
on the street. We will be making the front yard of our property more
affecting as well which in turn will help with property Value. All
properties on Armory St have parking on the side of the homes

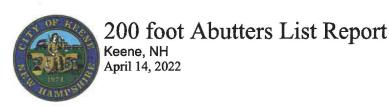
### 5. Unnecessary Hardship

- A. Owing to special conditions of the property that distinguish it from other properties in the area, denial of the variance would result in unnecessary hardship because:
  - i. No fair and substantial relationship exists between the general public purposes of the ordinance provision and the specific application of that provision to the property because:

It would cause hardship due to not allowing us to put in a proper driveway, which would allow us to park off the street. This makes our home less desirable then other homes in our area.

The general public would benefit from our cars being parked in a proper driveway due to there being more vocame to drive on Armory street. Especially during Fuller School drop off and pick up.





#### **Subject Property:**

Parcel Number:

529-020-000

CAMA Number:

529-020-000-000-000

Property Address: 146 ARMORY ST.

Mailing Address: SWEENEY STEVEN M. SWEENEY

BILLIEJO M. 146 ARMORY ST. **KEENE, NH 03431** 

Abutters:

Parcel Number:

529-019-000

CAMA Number:

529-019-000-000-000

Property Address: 140 ARMORY ST.

Parcel Number: **CAMA Number:**  529-021-000

529-021-000-000-000

Property Address:

150 ARMORY ST.

Parcel Number:

529-022-000

CAMA Number:

529-022-000-000-000

Property Address:

6 MORT AVE.

Parcel Number:

529-023-000

**CAMA Number:** 

529-023-000-000-000

Property Address: 12 MORT AVE.

Parcel Number:

529-024-000

CAMA Number: 529-024-000-000-000

Property Address:

36 EAST DIANE DR.

Parcel Number:

529-025-000

**CAMA Number:** Property Address:

529-025-000-000-000 38 EAST DIANE DR.

Parcel Number:

529-026-000

CAMA Number:

529-026-000-000-000

Property Address: 40 EAST DIANE DR.

Parcel Number:

529-027-000

CAMA Number:

529-027-000-000-000 42 EAST DIANE DR.

Property Address:

Parcel Number: CAMA Number: 529-028-000

Property Address:

529-028-000-000-000 44 EAST DIANE DR.

Parcel Number:

4/14/2022

529-029-000

CAMA Number: Property Address: 46 EAST DIANE DR.

529-029-000-000-000

Mailing Address: ZIEGLER FREDERICK W. III

140 ARMORY ST.

**KEENE, NH 03431** 

Mailing Address:

GROTTON, MICHAEL GROTTON

**MELISSA** 

150 ARMORY ST. **KEENE, NH 03431** 

Mailing Address:

SYLVIA, MICHAEL SYLVIA REBECCA A.

6 MORT AVE.

**KEENE, NH 03431** 

Mailing Address:

PRINCE CHARLES W.

12 MORT AVE. **KEENE, NH 03431** 

Mailing Address:

FAXON, GENE C.

36 EAST DIANE DR.

**KEENE, NH 03431** 

Mailing Address:

**GUNTHER, HARRIETT RUSH** 

38 EAST DIANE DR. KEENE, NH 03431-2610

Mailing Address:

WARD, DONNA

40 EAST DIANE DR. **KEENE, NH 03431** 

Mailing Address: SHEARER JAMES R. SHEARER TERRI

42 EAST DIANE DR. **KEENE. NH 03431** 


Mailing Address: LEPISTO BRUCE C. LEPISTO CAROL A.

44 EAST DIANE DR. **KEENE, NH 03431** 

Mailing Address: WEEKS, NATHAN N. WEEKS JESSICA J.

46 EAST DIANE DR. **KEENE, NH 03431** 

CAT Technologies



# 200 foot Abutters List Report

Keene, NH April 14, 2022

Parcel Number:

529-031-000

CAMA Number:

529-031-000-000-000 Property Address: 45 EAST DIANE DR.

Parcel Number:

529-032-000

CAMA Number:

529-032-000-000-000 Property Address: 43 EAST DIANE DR.

Parcel Number:

529-033-000

CAMA Number:

529-033-000-000-000 Property Address: 41 EAST DIANE DR.

Parcel Number:

529-034-000

CAMA Number:

529-034-000-000-000 Property Address: 39 EAST DIANE DR.

Parcel Number:

529-035-000

CAMA Number:

529-035-000-000-000

Property Address: 37 EAST DIANE DR.

Parcel Number:

530-002-000

**CAMA Number:** Property Address: 126 ARMORY ST.

530-002-000-000-000

Parcel Number:

530-003-000

**CAMA Number:** 

530-003-000-000-000 Property Address: 132 ARMORY ST.

Parcel Number:

530-004-000

CAMA Number:

530-004-000-000-000 155 ARMORY ST.

Property Address:

530-005-000

Parcel Number: CAMA Number:

530-005-000-000-000

Property Address:

153 ARMORY ST.

Parcel Number:

530-006-000

**CAMA Number:** 

530-006-000-000-000

Property Address: 149 ARMORY ST.

Parcel Number:

530-007-000

CAMA Number: Property Address:

530-007-000-000-000 143 ARMORY ST.

Parcel Number:

4/14/2022

530-008-000

CAMA Number: Property Address:

530-008-000-000-000 137 ARMORY ST.

Mailing Address: VORAVITTAYATHORN PANOM

45 EAST DIANE DR.

**KEENE, NH 03431** 

Mailing Address:

ST. PIERRE RICHARD D. ST. PIERRE

CELIA A.

43 EAST DIANE DR. **KEENE, NH 03431** 

Mailing Address:

KNOWLTON JO-ANN 41 EAST DIANE DR.

**KEENE, NH 03431** 

Mailing Address: BASSETT, WILLIAM C. CROSS ERIKA L.

39 EAST DIANE DR. **KEENE, NH 03431** 

WALDVOGEL JACQUELINE H. DRISKELL Mailing Address:

SHAWN M.

37 EAST DIANE DR. **KEENE, NH 03431** 

Mailing Address:

WOODSON, JASON D.

39 OLD HOMESTEAD HWY REAR NORTH SWANZEY, NH 03431-4433

Mailing Address:

HENRY ANN E. 132 ARMORY ST.

**KEENE. NH 03431** 

Mailing Address: MORELLI, HENRY E. III MORELLI

CYNTHIA L.

155 ARMORY ST. **KEENE, NH 03431** 

Mailing Address:

WILSON, NICHOLE LYNN WILSON

TOBIE LEE 153 ARMORY ST.

**KEENE, NH 03431** 

Mailing Address: THOMPSON JAMES GREENSPHAN BARI

149 ARMORY ST. **KEENE, NH 03431** 

Mailing Address:

143 ARMORY STREET LLC

137 ARMORY ST. **KEENE, NH 03431** 

Mailing Address:

REID ALAN P. REID LINDA E.

137 ARMORY ST. **KEENE, NH 03431** 





Parcel Number:

530-009-000

**CAMA Number:** 

530-009-000-000-000 Property Address: 127 ARMORY ST.

Parcel Number:

530-016-000

**CAMA Number:** 

530-016-000-000-000

Property Address: 364 ELM ST.

Mailing Address: WRIGHT, LAWRENCE B.

127 ARMORY ST. **KEENE, NH 03431** 

Mailing Address:

**BISSELL WAYNE R.** 

364 ELM ST.

**KEENE, NH 03431** 

4/14/2022